BUTTE AREA ONE FINAL RESTORATION PLAN

December 2012

Prepared By:

THE BUTTE NATURAL RESOURCE DAMAGE RESTORATION COUNCIL (BNRC)

AND THE STATE OF MONTANA

NATURAL RESOURCE DAMAGE PROGRAM (NRDP)

65 East Broadway

Butte, MT 59701

(406) 533-6882

I hereby approve of this final document, along with the associated final response to comments on the October 2012 draft version of this document:

Governor Brian Schwei

Ann 3, 2013

Signing Statement

With my signing of the final Butte Area One Restoration Plan and the Final Aquatic and Terrestrial Resources Restoration Plans I have one direction to the NRD staff in my role as the Trustee. I direct staff to investigate and analyze the costs and benefits of acquiring Silver Lake to be used for in stream flow in the area versus other potential sources for in stream flow. I believe this analysis needs to be done in order to make wise decisions in the future as the restoration efforts continue to reverse the damage done and restore the area for future generations of Montanans.

DATED: 2 January 2013

Brian Schweitzer Sovernor

Table of Contents

E	xecutiv	ve Summary	1
1	Intr	oduction and Background	3
	1.1	Purpose and Scope of this Document	3
	1.2	Background	3
	1.2.	.1 Butte Area One (BAO) Site Background and Injury Overview	3
	1.2.	Overview of 2008 Settlement Agreement on Butte Area One Injured Resources .	7
1.2.3		Overview of the BNRC Butte Area One Restoration Planning Process	8
	1.3	Public Participation	9
	1.4	Criteria for Decision Making	10
	1.4.	.1 Stage 1 Legal Criteria	10
	1.4.	.2 Stage 2 Policy Criteria	12
2	Res	storation Project Categories	14
	2.1	Restoration of the Upper Silver Bow Creek Corridor	14
	2.2	Waste Cover Improvements/Revegetation	15
	2.3	Stream Restoration	17
	2.4	Municipal Water System Improvements	20
	2.5	Storm Water Controls	21
	2.6	Recreation	23
	2.7	Small/Miscellaneous Projects	25
3	Res	storation Project Alternatives	26
	3.1	No Action Alternative	27
	3.2	BNRC Restoration Recommendation	27
	3.2.	.1 Restoration of the Upper Silver Bow Creek Corridor	27
	3.2.	.2 Waste Area Improvements/Revegetation	29
	3.2.	.3 Stream Restoration	30
	3.2.	.4 Municipal Water System Improvements	31
	3.2.	.5 Storm Water	32
	3.2.	.6 Recreation	32
	3.2.	.7 Small/Miscellaneous Projects	32

	3.2.8	BNRC Restoration Recommendation Cost Summary	33
	3.3	Restoration Alternative 1	33
	3.3.1	Parrot Tailings Removal	33
	3.3.2	Diggings East and Northside Tailings Removal	34
	3.3.3	Butte Chamber of Commerce Tailings	34
	3.3.4	Waste Area Improvements	34
	3.3.5	Restoration Alternative 1 Cost Summary	34
	3.4	Restoration Alternative 2	34
	3.4.1	Basin Creek Water Treatment Plant	35
	3.4.2	Basin Creek Dam Improvements	35
	3.4.3	Water Transmission Line Replacement	36
	3.4.4	Waste Area Improvements	36
	3.4.5	Restoration Alternative 2 Cost Summary	37
4	Con	parative Analysis of Restoration Alternatives	37
	4.1	Technical Feasibility	37
	4.2	Cost-Effectiveness and Cost-Benefit	38
	4.3	Additional Criteria	38
	4.4	Cost – Benefit Determination	13
5	Con	clusions and Recommendations2	13
6	Rest	oration Plan Implementation	14
L	ist of F	gures	
		Map of Silver Bow Creek Watershed	
L	ist of To	ables	
		BNRC Restoration Recommendation waste area improvement/revegetation funding	30
T	able 2	BNRC Restoration Recommendation Stream restoration projects funding summary 3 BNRC Restoration Recommendation Cost Summary	31
		•	10

Attachments

Attachment A: Definitions

Attachment B: BNRC Membership

Attachment C: BNRC Meeting Summaries

Appendices

Appendix A: Summary of Restoration Ideas

List of Acronyms

ARCO Atlantic Richfield Company

BAO Butte Area One

BNRC Butte Natural Resource Damage Restoration Council

BPSOU Butte Priority Soils Operable Unit

BSB Butte-Silver Bow City-County Government

CD Consent Decree

CERCLA Comprehensive Environmental Response Compensation and Liability Act

DCRP Draft Conceptual Restoration Plan

DEQ Montana Department of Environmental Quality

DOI U.S. Department of Interior

EPA U.S. Environmental Protection Agency

FWP Montana Fish, Wildlife and Parks

LAO Lower Area One

MBMG Montana Bureau of Mines and Geology

MOA Memorandum of Agreement

MOU Memorandum of Understanding

MSD Metro Storm Drain¹

NRDP Natural Resource Damage Program

ROD Record of Decision

RPPC UCFRB Restoration Plan Procedures and Criteria

TRC Trustee Restoration Council

CSKT Confederated Salish and Kootenai Tribes

UCFRB Upper Clark Fork River Basin

¹Metro Storm Drain (MSD) is a term used to describe the realigned and reconstructed channel of Silver Bow Creek from Texas Avenue to its confluence with Blacktail Creek.

Executive Summary

The 2008 Montana v. ARCO Consent Decree allocated \$28.1 million (M), plus interest, to restore, replace or acquire the equivalent of the injured groundwater and surface water of Butte Area One. The Governor created the Butte Natural Resource Damage Restoration Council (BNRC) to give the citizens of Butte a strong voice on how this fund should be spent. This nine member volunteer council, with assistance from the Montana Natural Resource Damage Program (NRDP), has developed this restoration plan to guide the expenditure of these funds. The BNRC recognizes that this important task must be accomplished with limited funds and resources.

Restoration typically follows remedy and goes beyond remedial actions in an effort to restore the injured natural resources. The BNRC started meeting in April 2010 with the expectation that their Butte Area One Restoration Plan would follow the anticipated Consent Decree for the Butte Priority Solis Operable Unit. It was also their desire to produce a restoration plan in time for Governor Schweitzer to consider it prior to the end of his term. At this time a Consent Decree finalizing the remedial actions for Butte Priority Solis Operable Unit has not been reached, however, in keeping with their goal, the BNRC has produced this restoration plan in time for the Governor's consideration. Since the final Butte Priority Solis Operable Unit remedy plan is unknown, this restoration plan is not as specific as the council had desired. Instead, it offers enough flexibility that it should complement the future remedy and not take its place.

In order to develop this restoration plan, the BNRC, with assistance from the NRDP, first produced the *Butte Area One Final Restoration Process Planning Document*. This document contains the legal criteria and policy criteria by which projects/alternatives would be evaluated. That document was subject to public review and was approved by the Governor in March 2012. The provisions in the planning document were followed during the production of this *Butte Area One Final Restoration Plan*. Throughout their course, the BNRC conducted a transparent decision-making process that allowed numerous opportunities for citizens to have direct input into the plan development, including multiple project scoping sessions. It became clear that the desire of the council and the community was to concentrate efforts primarily on direct restoration of the injured natural resources in Area One. As a result, the focal point of this restoration plan is "the BNRC Restoration Recommendation" which concentrates on the "restoration of the Upper Silver Bow Creek Corridor" from Texas Ave. to Montana St.

The BNRC Restoration Recommendation devotes these funds, approximately \$32M, into the following restoration categories: Restoration of the Upper Silver Bow Creek Corridor - \$10M; Water System Improvements - \$10M; Waste Cap Improvements/Revegetation - \$6M; Stream Restoration - \$4M; Storm Water Controls - \$0; Recreation - \$1M; and Small/Miscellaneous Projects - \$1M.

It is a requirement of Superfund Law, 43 CFR 11.82(a), that a reasonable number of possible alternatives for the restoration, rehabilitation or replacement of the injured natural resources be developed and considered. The alternatives produced in this restoration plan: "no action," "Alternative 1," and "Alternative 2" were originally developed by the NRDP for the 2007 Butte Area One Draft Conceptual Restoration Plan, but were updated and included as

alternative restoration actions in this plan. The merits of each alternative were compared using both the legal and BNRC policy criteria. Out of the four restoration alternatives considered, the "BNRC Restoration Recommendation" more completely achieves the goals of these criteria, produces the greatest benefits to the injured resources and replaces more of the services lost because of the injury, and aligns with the priorities of the Butte community; therefore, the BNRC Restoration Recommendation is the preferred alternative.

1 Introduction and Background

1.1 Purpose and Scope of this Document

This *Butte Area One Final Restoration Plan* describes the restoration plan the State of Montana will implement to restore the injured groundwater and surface water resources of Butte Area One. The Butte Natural Resource Damage Restoration Council (BNRC), with assistance from the State of Montana, Department of Justice, Natural Resource Damage Program (NRDP), developed this document for public consideration in fall 2012. Following consideration of public comment, the BNRC recommended this final version of this plan in December of 2012 for consideration of the Trustee Restoration Council (TRC) and approval of the Governor. The Governor approved this plan in December 2012.

This Final Restoration Plan is organized as follows:

- This introductory Section 1 describes the purpose and scope of this document and provides background on the Butte Area One site and the restoration planning steps that led to the development of this plan, including public involvement.
- Section 2 describes the restoration project categories the BNRC developed as a result of a public scoping process and used to generate restoration project alternatives.
- Section 3 describes the proposed restoration project alternatives.
- Section 4 provides a comparative analysis of the proposed restoration project alternatives.
- Section 5 identifies the BNRC's preferred and recommended restoration alternative (referred to herein as the "BNRC Restoration Recommendation") based on this analysis.
- Section 6 is a summary of the restoration plan implementation process.

1.2 Background

1.2.1 Butte Area One (BAO) Site Background and Injury Overview²

The deposition of wastes in the City of Butte from mining and mineral-processing operations has resulted in injury to groundwater resources and the surface water of Silver Bow Creek. Figure 1 depicts the Silver Bow Creek watershed in the headwaters area of the Upper

¹ This description of the BAO site is provided in the NRDP's February 2008 "Summary of 2008 Settlement of Clark Fork River Remediation and Natural Resource Damage Claims and Related Restoration Plans," available from the NRDP website at: http://doj.mt.gov/lands/naturalresource/resources/claims/settlementfactsheet2008.pdf.

² See "Final Response to Public Comment on the Draft Butte Area One Restoration Plan," prepared by the NRDP, December 2012.

Clark Fork River Basin. The injured alluvial groundwater and surface water in Butte is located in the south central portion of the Butte Priority Soils Operable Unit (BPSOU) referred to as "Area One." Area One is depicted in the red-outlined area on Figure 2. Many of the wastes in Area One are associated with five facilities – the Parrot Smelter, the Metro Storm Drain (MSD), the Butte Reduction Works, the Colorado Smelter, and the Berkeley Pit.

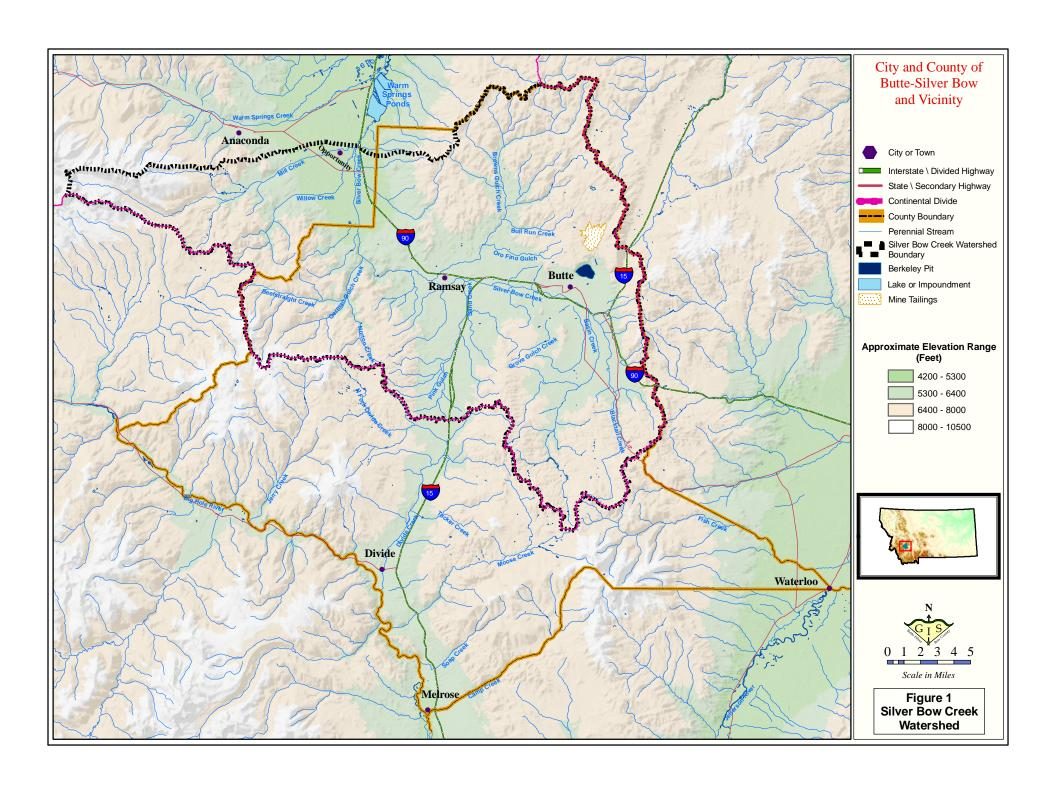
Injury to groundwater in Butte Area One has been demonstrated by the occurrence of concentrations of heavy metals (including cadmium, zinc, iron, lead, and copper), arsenic, and sulfate that exceed drinking water standards in the alluvial aquifer. The areal extent of the known contamination above drinking water standards of the alluvial aquifer is about a square mile and extends from the Parrot Tailings area down gradient along the historic Silver Bow Creek channel. The highest known concentrations of dissolved constituents in groundwater coincide with wastes from the Parrot mill and smelter. These leachable wastes have a volume of approximately 590,000 cubic yards.⁴ Other areas known as the Diggings East and Northside Tailings also contain contaminants that are most likely leaching metals into the groundwater and potentially to surface waters. In Lower Area One, west of Montana Street, most of the tailings were previously removed by ARCO; however, some slag and tailings from the Butte Reduction Works and Colorado Smelter remain in place and have the potential to leach metals to ground and/or surface water.

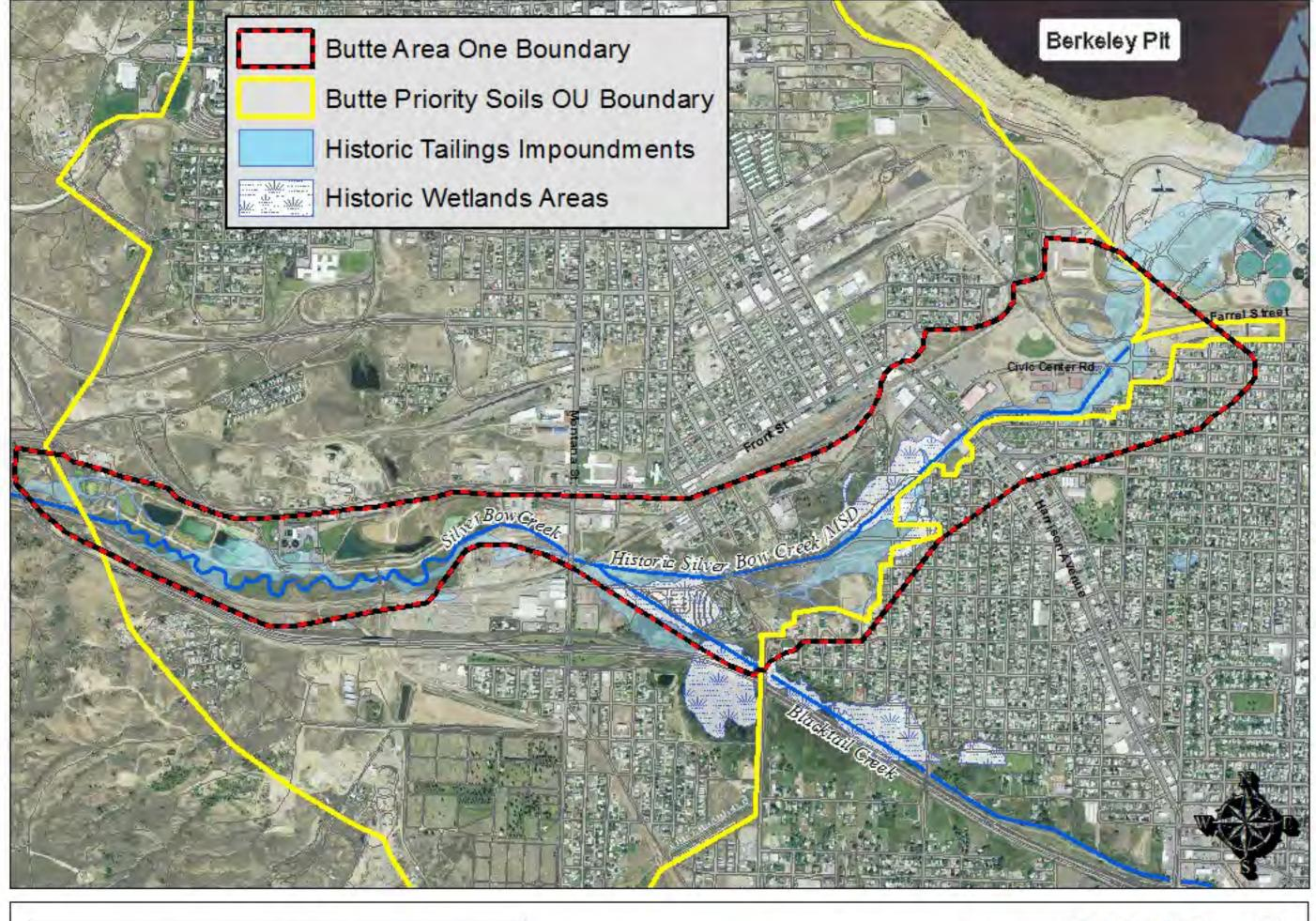
The discharge of contaminated groundwater and contaminated surface runoff to Silver Bow Creek in Butte Area One results in surface water and streambed contamination. The contaminated alluvial aquifer potentially discharges to Silver Bow Creek and Blacktail Creek. Surface runoff from storms and snowmelt can carry hazardous substances from hundreds of dispersed waste sources to Silver Bow Creek through surface drainages and the Butte storm water collection system.

_

³ Metro Storm Drain (MSD) is a term used to describe the realigned and reconstructed channel of Silver Bow Creek from Texas Avenue to its confluence with Blacktail Creek.

⁴ Parrot Tailings Volume Study, Montana Bureau of Mines and Geology, Open File Report #590, February 2010.





1.2.2 Overview of 2008 Settlement Agreement on Butte Area One Injured Resources

In 1983, the State of Montana filed a lawsuit in Federal District Court against the Atlantic Richfield Co. (ARCO) for injuries to the natural resources in the Upper Clark Fork River Basin (UCFRB), which extends from Butte to Milltown. The Montana v. ARCO lawsuit, brought under federal and state Superfund laws, sought damages from ARCO, contending that decades of mining and smelting in the Butte and Anaconda areas had greatly harmed natural resources in the basin and deprived Montanans of their use. In 1989, the Environmental Protection Agency (EPA) filed another lawsuit to establish ARCO's liability for remedial cleanup in the UCFRB.

In 1995, the State produced the *1995 Restoration Determination Plan*, which analyzed restoration alternatives and selected specific restoration and/or replacement alternatives for each of the nine injured resource areas covered under <u>Montana v. ARCO</u>, including Butte Area One, using U.S. Department of Interior (DOI) legal criteria.⁵

In 2005, the State produced the final Silver Bow Creek Watershed Restoration Plan, which identified and prioritized restoration needs in the Silver Bow Creek watershed, to serve as a guide to restoring natural resources in the watershed.⁶ Development of the plan involved extensive public input, and data collection and analysis, and identified 61 significant restoration needs within eight planning areas in the watershed.

In 2007, the State produced restoration plans for the Butte Area One, Smelter Hill Uplands, and Clark Fork River sites that were incorporated into the 2008 Consent Decree, which finally settled Montana v. ARCO.⁷ These plans included an analysis of restoration alternatives and selection of a preferred alternative that essentially revised the 1995 *RDP*'s restoration alternatives analysis for these three sites.

The State settled Montana v. ARCO through a series of settlement agreements, or consent decrees, completed and approved by the court in 1999, 2005 and 2008. One of the three injured areas in the UCFRB covered under the 2008 settlement agreement was the Butte Area One injured groundwater and surface water site, which is the focus of this restoration plan.

The 2008 Montana v. ARCO Consent Decree specifically allocated \$28.1 million in natural resource damages, plus interest, to restore, replace, or acquire the equivalent of injured natural resources at the BAO site, as provided for in the 2007 "Butte Ground and Surface Water"

7

-

⁵ Restoration Determination Plan for the UCFRB, prepared by the NRDP, with assistance from Rocky Mountain Consultants, Inc., dated October 1995.

⁶ Final Silver Bow Creek Watershed Restoration Plan prepared by the NDRP, dated December 2005. This plan is available from the NRDP website at:

https://files.doj.mt.gov/wp-content/uploads/2011/06/silverbowcreekrestorationplanfinal.pdf.

⁷Butte Ground and Surface Water Restoration Planning Process and Draft Conceptual Restoration Plan, prepared by the NDRP, dated November 2007; Revised Restoration Plan for the Clark Fork River Aquatic and Riparian Resources, prepared by the NRDP, dated November 2007; Draft Conceptual Smelter Hill Uplands Resource Restoration Plan, prepared by the NRDP, dated December 2007. These plans are available from the NRDP website at: https://doj.mt.gov/lands/lawsuit-history-and-setttlements-2/.

⁸ These settlements are summarized on the NRDP's website at: http://www.doj.mt.gov/lands/naturalresource/lawsuithistory.asp

Restoration Planning Process and Draft Conceptual Restoration Plan," (hereafter referred to as the "2007 BAO Draft Conceptual Restoration Plan.") The requirements of the Consent Decree are consistent with the natural resource damage provisions of the federal Superfund law and associated regulations which specify that any damages recovered from natural resource damage lawsuits may only be used to restore, replace, or acquire the equivalent of the injured natural resources that were the subject of the lawsuit (42 U.S.C. 9607). Attachment A provides the general definitions and examples of these terms.

The 2007 BAO Draft Conceptual Restoration Plan, which was "conceptual" in nature, generally set forth a restoration planning process to determine how the \$28.1 million settlement, plus interest, will be expended to restore or replace the injured resources. Under the process set forth in the *conceptual restoration plan*:

- 1. A final restoration plan will be developed based, in large part, on local input, subject to requirements of the law. This plan would allocate the entire \$28.1 million, plus interest, for Butte restoration projects;
- 2. A Butte Natural Resource Damage Restoration Council (BNRC) would be created for purposes of developing and recommending for approval the final restoration plan, in accordance with a specific planning process developed by the BNRC, subject to public comment, and approved by the Governor.

The Governor as trustee of the settlement money would approve a final BAO restoration plan, after considering public input and the recommendations of the BNRC, NRDP, and Trustee Restoration Council.

1.2.3 Overview of the BNRC Butte Area One Restoration Planning Process

The BNRC was created in early 2010, with six members appointed by Butte-Silver Bow Chief Executive Paul Babb and three members appointed by Governor Brian Schweitzer. Attachment B provides a list of BNRC members. The BNRC held its first meeting in April 2010.

The BNRC focused its efforts in its first year on becoming knowledgeable about the BAO site and the related remediation and restoration processes. The BNRC then developed a draft restoration planning process document in spring 2011 for consideration by the public. The BNRC revised the process document in January 2012 based on public comment. In March 2012, the revised process document was recommended for approval by the Trustee Restoration Council and approved by the Governor. This document, the *Butte Area One Final Restoration Process Planning Document*, ¹⁰ hereafter referred to as the *BAO Process Plan*, describes the procedures to

https://dojmt-zippykid.netdna-ssl.com/wp-content/uploads/Jan2012proposedfinal BAO-Process-Document.pdf

⁹ The 2007 BAO Draft Conceptual Restoration Plan, along with the Consent Decree, is available on the NRDP's website at:

DCRP: http://www.doj.mt.gov/lands/naturalresource/resources/claims/butteareaonerestorationplan2008.pdf; Link to 2008 Consent Decree: http://doj.mt.gov/lands/naturalresource/resources/claims/consentdecree2008.pdf; The BAO Final Restoration Process Planning Document is available on the NRDP's website at:

be followed and the criteria to be used in developing and obtaining approval of a final BAO restoration plan and the role of the major entities involved in that process.

From April 2010 through November 2012, the BNRC held 42 meetings and went on several field trips to further develop its knowledge of the remediation and restoration processes specific to the Butte Area One site and to develop this restoration plan. Attachment C provides a summary of the BNRC meetings to date and lists the major topics covered at each meeting.

In the spring of 2012, the BNRC solicited the public for restoration project ideas and alternatives to be considered for the expenditure of BAO settlement funds. The BNRC also conducted extensive public outreach about this solicitation process and held two workshops in March of 2012. In response to these outreach efforts, the public submitted approximately 100 BAO restoration project ideas. Appendix A provides a summary table of the ideas submitted by the public.

In May 2012, the NRDP, at the request of the BNRC, screened the possible restoration ideas to determine whether they met the legal threshold of restoring or replacing the injured natural resources of the Butte Area One site, namely groundwater and the aquatic resources of Silver Bow Creek, that were the subject of the \$28.1 million claim recovered from ARCO. The BNRC then met several times to consider and categorize the ideas that met the legal threshold. In June 2012, the BNRC conducted a "straw poll" to allocate restoration funding for seven different restoration categories. The BNRC allocated the \$32 million, which was the approximate BAO Settlement Fund balance as of December 31, 2011.

Following the June 2012 meeting, the BNRC held five additional meetings in July and August of 2012 to evaluate its initial funding allocations. At these "working sessions," public participation and comment was solicited and considered at various points during these meetings. The BNRC's final category fund allocations decided upon at its August 30, 2012 meeting were as follows:

- Restoration of the Upper Silver Bow Creek Corridor \$10 million;
- Water system improvements \$10 million;
- Waste cap improvements/revegetation \$6 million;
- Stream restoration \$4 million;
- Storm water controls \$ 0:
- Recreation \$1 million;
- Small/Miscellaneous projects \$1 million.

The BNRC Restoration Recommendation described and analyzed in Section 3 of this Restoration Plan is based on the above allocations.

1.3 Public Participation

The BNRC designed the restoration planning and decision making methods outlined in the *BAO Process Plan* with numerous opportunities for public comment in order to ensure that all viewpoints were considered to the fullest possible extent. The public comment on this

restoration plan is just one of the many opportunities that have been provided to the public for participating in this restoration planning effort.

The State of Montana and the BNRC recognize the importance of public input and participation in the restoration planning process. Involving the public in restoration planning promotes better decision making.

The BNRC serves as an important voice of the citizens of Butte and Montana on matters related to the restoration of the injured natural resources of Butte Area One. The Council facilitates public dialogue on and promotes public understanding of restoration and remediation issues of Butte Area One. In accomplishing its mission, the BNRC's decisions can be viewed as part of the meaningful public participation in the Butte Area One restoration planning process.

1.4 Criteria for Decision Making

The 2012 BAO Process Plan outlined the criteria that will be used to analyze restoration alternatives and to decide on the preferred alternative(s). The criteria are grouped into two sets reflecting their derivation from two different sources: legal and policy. The "Stage 1 Legal Criteria" are derived primarily from the criteria set forth in the U.S. DOI natural resource damage assessment regulations, which trustees are to use when selecting restoration projects. The Stage 1 Criteria also include a criterion reflecting the additional factors the State is to consider under the Memorandum Of Agreement with the Confederated Salish and Kootenai Tribes and the U.S. DOI. The "Stage 2 Policy Criteria" have been developed by the BNRC to promote the goals important to them. The BAO Process Plan's description of both Stage 1 and 2 criteria is listed below. An evaluation of alternatives based on these criteria is found in chapter 4.

In applying these criteria to evaluate proposed restoration projects, the criteria will be evaluated qualitatively rather than quantitatively. The importance of each criterion as applied to individual alternatives will vary depending upon the nature of the alternatives.

1.4.1 Stage 1 Legal Criteria

The Stage 1 Legal Criteria that the BNRC, with assistance from the NRDP, used to evaluate restoration alternatives are as follows:

<u>Technical Feasibility</u>: This criterion evaluates the degree to which a project employs well-known and accepted technologies and the likelihood that a project will achieve its objectives. Obviously, projects that are technologically infeasible will be rejected. However, projects that are innovative or that have some element of uncertainty as to their results may be approved. Different projects will use different methodologies with varying degrees of feasibility. Accordingly, application of this criterion will focus on an evaluation of a project's relative technological feasibility.

<u>Relationship of Expected Costs to Expected Benefits</u>: This criterion examines whether a project's costs are commensurate with the benefits provided. In doing so, the costs associated

with a project, including costs other than those needed simply to implement the project, and the benefits that would result from a project, will be determined. Application of this criterion is not a straight cost-benefit analysis, nor does it establish a cost-benefit ratio that is by definition unacceptable. While it is possible to quantify costs, quantifying benefits is more difficult. Requiring projects to meet some established cost-benefit ratio would likely result in the rejection of many worthwhile projects because of the difficulty in quantifying the benefits to resources and services resulting from the implementation of the projects.

<u>Cost-effectiveness</u>: This criterion evaluates whether a particular project accomplishes its goal in the least costly way possible. To apply this criterion in a meaningful fashion, all of the benefits a project would produce must be considered, not just cost; otherwise the focus would be too narrow. Take the example of a project that would fully restore a given resource in a short period of time compared to another project that would restore the same resource at less cost but over a longer period of time. Considering only that the second project is less expensive than the first project ignores the benefits resulting from a relatively shorter recovery period. In this example, since an accelerated recovery time is a benefit, it would need to be factored into a determination of cost-effectiveness.

Results of Response Actions: This criterion considers the results or anticipated results of response actions underway, or anticipated, in the Upper Clark Fork River Basin. Numerous response actions are ongoing and additional response actions are scheduled to begin in the next several years, continuing for many years into the future. Application of this criterion will require assessment of response actions at an adequate level of detail, given the inherent uncertainties associated with this task, in order to make projections as to their effects on resources and services. Consideration of response actions will occur in two principal contexts:

- Evaluating what is necessary in the way of restoration of resources and services in light of the ongoing and planned response actions.
- Evaluating the degree of consistency between a project and a response action looking at whether a project builds on a response action or, at the other end of the spectrum, seeks to undo a response action. Those projects that do the former as opposed to the latter will generally be favored.

Adverse Environmental Impacts: This criterion weighs whether, and to what degree, a project will result in adverse environmental impacts. Specifically, there will be an evaluation of significant adverse impacts, which could arise from a project, short term or long term, direct or indirect, including those that involve resources that are not the focus of the project. To do so, the dynamics of a project and how that project will interact with the environment must be understood.

Recovery Period and Potential for Natural Recovery: This criterion evaluates the merits of a project in light of whether the resource is able to recover naturally and, if a resource can recover naturally (i.e., without human intervention), how long that will take. This will place a project's benefits in perspective by comparing the length of time it will take for the resource to recover if the project were implemented, with the length of time for natural recovery. (The term

"recovery" refers to the time it will take an injured natural resource to recover to its "baseline," i.e., pre-injury condition.) If a resource will not recover without some action or if natural recovery will take a long time, a restoration action may very well be justified. Conversely, if a resource is expected to recover on its own in a short period of time, a restoration action may not be justified.

<u>Human Health and Safety</u>: This criterion evaluates the potential for a project to have adverse effects on human health and safety. Such a review will be undertaken not only to judge a particular project but also to determine if protective measures should be added to the project to ensure safety.

<u>Federal, State, and Tribal Policies, Rules and Laws</u>: This criterion considers the degree to which a project is consistent with applicable policies of the State of Montana and applicable policies of the federal government and Tribes (to the extent the State is aware of those policies and believes them to be applicable and meritorious). In addition, projects must be implemented in compliance with applicable laws and rules, including the consent decrees and this restoration planning process.

Resources of Special Interest to the Tribes and DOI: This criterion considers whether an alternative is consistent with the provisions of the State's Memorandum of Agreement (MOA) with the Department of Interior and Confederated Salish and Kootenai Tribes. Pursuant to the MOA, the State is to pay particular attention to natural resources of special interest to the Tribes and/or DOI, including attention to natural resources of special environmental, recreational, commercial, cultural, historic, or religious significance to either the Tribes or the United States. The MOA also provides for the State to pay particular attention to "Tribal Cultural Resources" or "Tribal Religious Sites," as those terms are defined in the MOA.

1.4.2 Stage 2 Policy Criteria

In addition to the legal criteria, the BNRC has selected the following policy criteria that will be applied when considering prospective restoration projects for Butte Area One. Prospective projects need not meet all of these criteria to be recommended for implementation; however, generally (all else being equal), projects that address these criteria will be ranked higher than those that do not. These policy criteria are reflective of the BNRC's goals (see Attachment B) and listed in order of importance to the BNRC.

<u>Restoration of Injured Resources</u>: This criterion will examine whether and to what extent a project directly restores injured resources. Preference will be given to restoration over replacement of injured resources and to restoration activities that integrate with remediation activities.

¹¹ Memorandum of Agreement among the State of Montana, Confederated Salish and Kootenai Tribes and United States Department of Interior Regarding Restoration, Replacement, or Acquisition of Natural Resources in the Clark Fork River Basin, dated November 1998. This agreement is available from the NRDP website at http://doi.mt.gov/lands/naturalresource/grantapplications.asp#guidance.

<u>Public Support</u>: This criterion will assess the level of public support for a project. Preference will be given to those projects with demonstrated public support over those without such demonstrated support.

Benefits to Butte Area One: This criterion will examine the benefits that will occur specifically to the injured groundwater and surface water resources of Butte Area One. Preference will be given to projects that offer benefits to these injured natural resources and the services they provide over projects that benefit resources and associated services outside of Butte Area One.

Silver Bow Creek Ecosystem Health: This criterion examines the relationship between a particular project and overall resource conditions in the Silver Bow Creek Watershed. Preference will be given to projects that fit within a broad ecosystem concept in that they improve a resource problem(s) when viewed on a watershed scale (including how it helps protect the downstream areas of Silver Bow Creek from further releases of hazardous substances), are sequenced properly from a watershed management approach, and are likely to address multiple resource problems in the Silver Bow Creek watershed. As part of the evaluation of this criterion, priorities and projects that meet the legal threshold identified through other relevant documents, including but not limited to those listed in Attachment D, will be considered.

<u>Long-Term Effectiveness</u>: The long-term effectiveness of a project will be evaluated. Preference will be given to projects that offer benefits in the long-term over those that offer short-term benefits.

<u>Matching Funds and Cost Sharing</u>: This criterion examines whether and to what degree a project, or the selected portion of a project proposed for restoration funding, has funding from another source. Leveraging the recovered natural resource damages produces obvious efficiencies.

<u>Coordination and Integration</u>: The degree to which a restoration project is coordinated or integrated with other ongoing or planned actions in Butte and the surrounding area of the Silver Bow Creek watershed will be examined. This is in addition to the coordination with EPA response actions, which is separately addressed under the "Results of Response Actions" criterion. Projects that can be efficiently coordinated with other actions may achieve additional cost savings.

Normal Government Functions: This criterion evaluates whether a project involves activities for which a governmental agency would normally be responsible or that would receive funding in the normal course of events and would be implemented if recovered natural resource damages were not available. BAO settlement funds may be used to augment funds available to government agencies, if such cost sharing would result in the implementation of a restoration project that would not otherwise occur through normal government function. Based strictly on this criterion, a project involving activities that would fall within normal government responsibilities may be ranked lower than a project that does not fall within this category.

2 Restoration Project Categories

Project ideas received by the BNRC from the public, Butte-Silver Bow agencies, and the NRDP staff were each assigned into broad restoration categories: Upper Silver Bow Creek corridor restoration; mining waste area improvements and revegetation; stream restoration; Butte-Silver Bow municipal water system improvements; storm water controls; recreation; and small/miscellaneous projects. Appendix A summarizes these project ideas by category. The following sections describe the project ideas evaluated for each restoration category and provide a preliminary screening.

Generally, projects not considered further in this analysis did not meet one or more legal or policy criteria described in the 2012 BAO Process Plan. In instances where a project idea would interfere with ongoing or future remedial actions, the idea was also screened from further consideration in this Plan. Section 3 presents the restoration project alternatives which include projects proposed by the public, Butte-Silver Bow, and the NRDP.

2.1 Restoration of the Upper Silver Bow Creek Corridor

A total of 30 ideas related to mine waste removal and restoring the Upper Silver Bow Creek corridor were received from the public in the spring of 2012. Thirteen of these ideas were related to removing remaining tailings from Silver Bow Creek and the remainder of the ideas generally involved the removal of the Parrot Tailings, Diggings East, or Northside Tailings. Below is a summary description of the 30 proposed ideas that focused on removing mining wastes within or near Butte Area One.

Public ideas #1 and 87 through 99 would remediate and restore Silver Bow Creek from Texas Avenue to Montana Street by removing mining wastes left in place in or near the creek and on adjacent lands. The ideas viewed removal of mining wastes as a fundamental first step towards restoring Silver Bow Creek to a fully functioning fishery. These ideas could be coordinated with the stream restoration components of Public Idea #1, which calls for restoration in Butte Area One with the goal of being a restored fishery.

Public idea #11 also supported the concept of removing tailings and other mine wastes from Silver Bow Creek within Butte Area One. The letter of support referenced the Parrot Tailings, Diggings East and Northside Tailings, and the need for removal of those wastes and restoration of the areas. This idea shares a common theme with public idea #18 which also proposes removal of tailings remaining in the Silver Bow Creek corridor.

Public idea #12 supported the removal of the Parrot Tailings, Northside Tailings and the Diggings East, the restoration of Silver Bow and Blacktail Creeks, and construction of a park/trail/interpretation center in Lower Area One west of Montana Street. The proponent advocated negotiating additional response action monies from ARCO for the tailings removal.

Public ideas #16, 17, 22, 25, and 41 all advocated removal of the Parrot Tailings. Several of the proponents stated that the tailings removal should be completed with a funding source outside of

the Butte Area One NRD funding. The NRD funds would then be used to revegetate and otherwise restore the area.

Public ideas #29, 49, 53, and 54 advocated removing mine waste contaminated material throughout the BAO (including all of Diggings East and Northside Tailings) to protect water quality, improve local fisheries, and to protect human health.

Public idea #50 was to stop organic contaminants from entering Silver Bow Creek near Montana and Front Streets by excavating and removing petroleum contaminated subsurface soils south of the old Holland Rink. The organic contamination noted in this idea may be the subject of further investigation by the Montana Department of Environmental Quality Waste and Underground Tank Management Bureau. Because there are regulatory tools available for addressing petroleum contamination, this idea will not be considered further in this restoration plan.

Public idea #63 would remove mine wastes in the wetland areas near the Butte Chamber of Commerce building and on both sides of Interstate 90. This idea could be coordinated with the stream restoration alternative idea of developing the shallow pond near the Butte Chamber of Commerce and Blacktail Creek into a fishing pond, and with public idea #37 to develop the wetland south of Interstate 90 and west of Elizabeth Avenue into publicly accessible recreation area.

Public idea #71 was to remove slag and mine waste dumps along Moulton Road just north of the Moulton Water Treatment Plant. This site is located outside of the Butte Priority Soils Operable Unit in an area known as the Westside Soils Operable Unit. The EPA has not completed their remedial investigation of this operable unit, and has not issued its record of decision for the site. Since future Superfund response actions could possibly address these sites, it is premature to commit restoration funds to address these wastes; therefore, this idea will not be considered further in this restoration plan.

2.2 Waste Cover Improvements/Revegetation

A total of 11 waste area improvements/revegetation project ideas were received from the public in April of 2012. These are areas where waste was left in place and covered under the Superfund remedy. Also, the NRDP proposed conducting a sizable restoration effort for the waste covers in its 2007 BAO Draft Conceptual Restoration Plan; and likewise, the local government submitted a "Butte Tree Planting Project" to the BNRC in February of 2012. Below is a description of the 13 proposed ideas to revegetate and/or improve waste areas that have various depths of soil covers.

In the 2007 Draft Conceptual Restoration Plan, the NRDP proposed placement of up to 12 inches of growth medium (topsoil, fertilizer, compost, mulch and/or other soil amendments) on previously un-reclaimed or poorly reclaimed waste sites that are protected from future development (areas designated by Butte-Silver Bow County as "open space"). This project involves placement of growth medium and a diverse seed mix on approximately 100 acres. This

plan identifies several discrete areas within the Butte Priority Soils Operable Unit that comprise the 100 acres and provides detailed cost estimates for performing the work.

Butte-Silver Bow's proposal calls for testing soil properties and potentially adding soil to increase the depth up to 24 inches to make it more suitable for planting forbs and shrubs. Up to 48 inches of soil would be placed in areas for planting trees. Compost and other soil amendments would be used where needed to enhance soil properties to promote plant growth. Mature trees would be planted and a diverse seed mix would be applied to complete revegetation in open space areas on Butte Hill and in Butte Area One.

Public idea #4 involves revegetating a community park at Britannia Boulevard. The park grounds are situated on the reclaimed workings of the Britannia Mine and currently do not support healthy vegetation. This project calls for covering the disturbed areas with growth medium; applying seed, fertilizer, and mulch; and, possibly planting sapling trees. This proposal could be coordinated with the revegetation and soil cover improvements components of the 2007 NRDP Conceptual Restoration Plan and proposed Butte-Silver Bow tree planting project.

Public ideas #14, 15, 23, and 59 all propose a combination of planting trees, shrubs, native grasses, and forbs in reclaimed areas, fields and parks, and in other un-reclaimed areas. Some areas could also require soil amendments to promote plant growth. The Missoula Gulch area was noted as one particular area in need of restoration efforts. Most of these projects have significant overlap with the revegetation and soil cover improvements components of the NRDP Conceptual Restoration Plan and with the tree planting project proposed by Butte-Silver Bow. Both the NRDP restoration plan and the Butte-Silver Bow tree planting project are more fully developed as conceptual restoration projects; therefore, the more general project ideas will not be considered as stand-alone ideas, but rather they could be incorporated into one of the two major revegetation plans.

Public idea #39 was to plant trees and shrubs in McGruff Park. The proponent noted that the park is 2.3 acres, but only 15 trees are present. The proponent proposed planting 30 to 50 additional trees and perimeter shrubs and hedges. It was also observed that this proposal could be coordinated with the tree planting project proposed by Butte-Silver Bow, with a focus on restoration rather than beautification. This project was sponsored by Northwestern Energy and implemented by the Urban Forestry Board and volunteers in September 2012.

Restoration project idea #50 proposes planting native aspen, Swedish Aspen, and flowering shrubs on a 6.26 acre tract of land owned by Butte-Silver Bow, Montana Resources, and ARCO. The tract of land is the approximate south slope of the reclaimed Parrot Mine dump. Nearly 5,000 native aspen, 376 Swedish aspen, and an unspecified quantity of shrubs as seed would be planted over a three year period. Montana Resources and ARCO would be asked to fund the plantings on their respective properties. There is a nearby water supply, and the project sponsor proposed the installation of a water delivery system for tree watering. This restoration effort could possibly be coordinated with the tree planting project proposed by Butte-Silver Bow. The proponent, however, does suggest a discreet area for the work and a specific mix of trees designed to produce a visual context for historical Finntown, which would need to be limited to restoration only.

Public idea #56 was submitted by personnel at Montana Tech and proposes ten years of funding for an active demonstration project titled "Restoring Native Plant Diversity in the Upper Clark Fork Basin." The initial demonstration project was funded by the NRDP using Upper Clark Fork River Basin settlement funds in 2008. This proposal asks for a continuation of that effort for 10 more years. Key components of the proposal included continued maintenance of a forb orchard, production of forb sods, collection of seeds, and expansion and maintenance of greenhouses for plant overwintering. The forbs and forb products (seed and sod) would be planted on reclaimed waste areas on the Butte Hill and within Butte Area One to stabilize soils and reduce potential sediment transport. The greenhouse and forb orchard are located on the Montana Tech campus. This proposal was also submitted to the NRDP for consideration as an UCFRB terrestrial project.

Public idea #64 proposes to plant native grasses, plants, and trees in an open space area behind Hillcrest Elementary School. This proposal could also be coordinated with the revegetation and soil cover improvements components of the NRDP Conceptual Restoration Plan and with a tree planting project proposed by Butte-Silver Bow.

Public idea #72 is a University of Montana proposal promoting native plant diversity in the BPSOU through planting diverse and weed resistant mixes of native species and by applying biochar and solarization weed control methods. Similar to public idea #56, this project proposed establishing a forb orchard and utilizing greenhouses to start plants for replanting at locations within Butte Area One and on the Butte Hill. Missoula, Montana is the proposed location for the forb orchard and greenhouse trials. The forbs and seed produced by these facilities would be used to maintain existing demonstration plots. University of Montana requests funding over a ten year period beginning in 2013. This idea has significant technical similarities to public idea #56, but its out-of-town location makes it less cost effective than idea #56.

Public idea #81 is a demonstration project for developing soil-free grass, forb, and shrub mats. The mats would compare three different seed sources, including seed produced by Montana Tech. The project goal is to commercialize plant mats for establishing metals/acid tolerant native plant communities. This idea overlaps with Public idea #56 for restoring native plant diversity. Because it overlaps with Public idea #56 for restoring native plant diversity, and because it does not have the established performance record of idea #56, public ideas #72 (University of Montana native plant diversity proposal) and #81 (development of vegetation mats) will not be considered further in this restoration plan as stand-alone project ideas.

2.3 Stream Restoration

A total of 11 ideas related to stream/water features restoration were received during the public solicitation process. Five additional ideas were generated by Butte-Silver Bow and by the BNRC. Below is a summary of those 16 proposed stream restoration ideas.

Public idea #13 would use water from the Basin Creek Reservoir to provide increased flows in Silver Bow Creek for the purpose of improving the fishery. The Butte-Silver Bow Water Utility Division has gone on record that they plan to build a water treatment plant for the

Basin Creek system, so it is unlikely that this source of water could be used to augment in-stream flows for Silver Bow Creek; therefore, this idea will not be considered further in this restoration plan.

Public idea #30 is to construct a storm water retention pond in the Silver Bow Creek stream channel just before its confluence with Blacktail Creek. The retention pond would be maintained as a small recreational fishing pond. The BNRC and the NRDP believes there will be additional remedial actions in the area proposed for this idea. In light of that potential conflict, this idea will not be considered further in this restoration plan.

Public idea #36 involves replacing culverts with a bridge where the Pony Express Trail crosses over Browns Gulch Creek just north of Ramsay. The streambed in this area would also be restored. The project location is over five miles downstream from Butte Area One. Given that the restoration needs in Butte Area One far exceed the funds available, the BNRC developed a policy criterion that gives preference to projects that directly impact the injured resources of Butte Area One; therefore this project, as well as others with no direct ties to this injured area, will not be considered for implementation using BAO restoration funds.

Public idea #42 would implement recommendations from the "2005 Silver Bow Creek Watershed Restoration Plan" (NRDP, 2005) and the "2009 Current Status of Blacktail Creek, Recommendations for Habitat Improvement, and Suggested Implementation Plan" funded by the Mile High Conservation District & City-County of Butte-Silver Bow. This project would implement recommendations from the 2009 study which analyzed a 6.3 mile section of Blacktail Creek from the Nine Mile to the northern end of the Butte Country Club golf course and the Interstate 15/90 crossing. The study examined opportunities for improving substrate quality, improving stream flow conditions, addressing fish barriers, improving land use practices, increasing woody plant densities within the riparian corridor, and physically manipulating the channel. The goals of future projects were to reestablish Westslope Cutthroat Trout fishery, enhance in-stream flows, and contribute to a functioning stream channel and habitat system. The study produced two primary recommendations: to improve historical diversions of the creek, and to coordinate the varied land management practices of the 70-plus landowners along this stretch of the creek. The project would also provide public access to portions of Blacktail Creek owned by Butte-Silver Bow by constructing a trail and an interpretation system beginning at the north end of the Butte Country Club and continuing south to connect with the Continental Drive Trail near the High Altitude Speed Skating Center.

Public idea #47 would restore the Blacktail Creek (a.k.a. Bell Creek) through Father Sheehan Park to a pre-disturbance condition. This idea is considered an extension of the Blacktail Creek restoration ideas #42, so it will not be considered as a stand-alone restoration idea.

Public idea #52 would restore a portion of Horse Canyon Creek adjacent to Farrel Street. This creek section is on the northern side of Farrel Street, beginning at Texas Street and continuing along Continental Drive to Grand Ave. This reach is approximately 1.5 miles and historically it was a tributary to Silver Bow Creek. The upper reaches of Horse Canyon Creek are currently cut off by the Continental Pit. Re-routing of surface water through this area will be

addressed under the Mine Flooding Consent Decree. Contaminated soil and sediment in Horse Canyon Creek streambed from Texas Avenue to the Montana Resource's guard shack is being addressed by remedy under the 2011 Unilateral Administrative Order issued by the EPA. Because of the pending remedy and response action, this idea will not be considered further in this restoration plan.

Public idea #58 would help restore Silver Bow Creek to a natural fishery which supports salmonids, benthic organisms, and aquatic insects. Water quality would be improved by diverting water from the top reach of Silver Bow Creek above Moulton Reservoir to the lower reach at Texas Avenue or by discharging Silver Lake water to Silver Bow Creek at Texas Ave. The concept of increasing flows in Silver Bow Creek using Moulton Reservoir drainage or Silver Lake water conflicts with municipal water supplies and other water. Also, the Mine Flooding Consent Decree will address diversion of surface water around the Yankee Doodle Tailings Pond once current mining operations cease. Therefore, this idea will not be considered further in this restoration plan.

Public idea #61 would restore Basin Creek along its reach through the airport authority property at Bert Mooney Airport. The project would eliminate areas where Basin Creek floods on airport property. Based on BNRC's policy criterion that gives preference to work in BAO and limited funding, this project will not be considered further in this restoration plan as a standalone project idea. Improvements in this reach of Basin Creek that may directly benefit Blacktail Creek and Silver Bow Creek in Butte Area One such as increased in-stream flow and reduced sedimentation are considered a sub-component of other Blacktail Creek restoration ideas.

Idea #73 submitted by Butte-Silver Bow is a proposal to study the maximum feasible beneficial public use for surface and near-surface water bodies in and around Butte Area One. The study would involve evaluation of water bodies through a study of soil toxicity, ground and surface water toxicity, property ownership, zoning and growth policy status, and potential site improvements. Maximum beneficial uses for each water body may include stream restoration, revegetation, mine waste removal, recreation, water systems improvements, and storm water controls. Water bodies and riparian areas would be evaluated through soil and water sampling and analysis of potential engineered improvements. Specific improvement recommendations for each water body would be proposed at the end of the study.

Public idea #100 would involve restoration of approximately 1,300 feet of Basin Creek through the Butte Country Club. The Butte Country Club proposed to install a drainage system on hole #8 and to extend another drain system recently installed. Because of the new drains, the Butte Country Club believes that significantly increased flows would be expected in Basin Creek and that the creek channel and its banks will need to be altered or protected to reduce erosion. Based on BNRC's policy criterion that gives preference to work in BAO and limited funding, this project will not be considered further in this plan as a stand-alone project idea. Improvements in this reach of Basin Creek that may directly benefit Blacktail Creek and Silver Bow Creek would be evaluated by public idea #42.

Idea #2 from the Silver Bow Creek Watershed Restoration Plan was to protect Yankee Doodle Creek from potential pollution sources and activities that may threaten water quality.

This idea received a "very high" ranking in the Watershed Restoration Plan. However, because the Mine Flooding Consent Decree and future response actions will address surface water upstream from the Yankee Doodle Tailings Pond once current mining operations cease, this idea will not be considered further in this plan.

Idea #4 from the 2005 Silver Bow Creek Watershed Restoration Plan also received a "very high" importance ranking and would support activities to protect Westslope Cutthroat Trout in the upper reaches of Basin Creek. The proposal would evaluate Westslope Cutthroat Trout habitat above Basin Creek Reservoir and in other parts of Basin Creek. The cutthroat trout fishery in upper Basin Creek is isolated from the lower watershed by fish passage barriers, and it is unlikely that this project would benefit the injured resources of Butte Area One. Because the BNRC policy criteria for restoration decision making gives preference to projects which directly benefit BAO injured groundwater and surface water resources, this idea will not be considered further in this restoration plan.

Idea #16 from the 2005 Silver Bow Creek Watershed Restoration Plan received a "high" importance ranking and would support activities to protect Westslope Cutthroat Trout in the upper reaches of Blacktail Creek. The proposal would evaluate Westslope Cutthroat Trout habitat and habitat improvement projects in Blacktail Creek. This idea is considered a subcomponent of other Blacktail Creek restoration ideas; therefore, it will not be considered further in this restoration plan as a stand-alone idea.

Several of the public ideas for stream restoration involve revegetation and enhancing woody vegetation within the Blacktail Creek riparian corridor. The BNRC proposed incorporating a program to establish woody vegetation on portions of the Blacktail Creek, its smaller tributaries, and the Silver Bow Creek riparian corridors. This idea would complement other ideas for stream restoration involving pollution control and fisheries improvement.

2.4 Municipal Water System Improvements

The public submitted a total of three ideas with a drinking water supply component in March and April of 2012. Butte-Silver Bow also submitted a proposal for at least \$10 million for a Basin Creek water treatment plant. The Butte-Silver Bow proposal is consistent with the Basin Creek Reservoir water treatment upgrade alternative detailed in the 2007 BAO Draft Conceptual Restoration Plan and in the 2012 Butte-Silver Bow water system master plan update. Below is a summary description of the five proposed ideas to incorporate a waste water or drinking water project into Butte Area One restoration alternatives. One project request was submitted for infrastructure improvements at the World Museum of Mining which did not meet the NRDP legal criteria and cannot be considered for restoration funding. The legal threshold criterion that a project must restore or replace the injured resources of alluvial groundwater and surface water in Butte Area One, or replace a lost service that the injured resource provided, was not evident in this proposal.

Public idea #8 would use Silver Lake water for Butte's domestic water system. The use of Silver Lake water for municipal use was considered by Butte-Silver Bow in the 2012 Master Plan as an alternative, however, Butte-Silver Bow has chosen treatment of the Basin Creek water

supply to supplement municipal water needs with that of the Big Hole River water supply. A request for at least \$10 million for a water treatment plant for Basin Creek Reservoir water was made to the BNRC in a presentation by the Butte-Silver Bow Chief Executive at the June 26, 2012 BNRC meeting. Because of the ongoing efforts for Basin Creek Reservoir water to be utilized as a municipal supply, the idea for use of Silver Lake water will not be considered further in this plan.

Public idea #31 is to build a treatment facility for the groundwater in Butte Area One. The treated groundwater would be used to increase flows in Silver Bow Creek and to irrigate parks or sports fields. Using groundwater to irrigate parks and sports fields would reduce demand on Butte's domestic water system. Using existing groundwater to irrigate parks in Butte is also discussed in public idea #34. Capturing and treating alluvial groundwater in Butte Area One is the selected remedy in the EPA's 2006 Record of Decision for the BPSOU. Therefore ARCO and the other BPSOU responsible parties are obligated perform this duty. Captured groundwater is treated with lime at the Butte Treatment Lagoons located in Lower Area One, and the cleaned water is discharged to Silver Bow Creek. Since this is a remedy issue, this idea will not be considered further in this restoration plan.

Public idea #34 is similar to public idea #40 in the small/miscellaneous projects category because it involves drilling wells and using groundwater to irrigate park lands, sports complexes, and other open spaces to reduce demand on Butte's domestic water system. Like public idea #40, it will not be considered further.

Butte-Silver Bow is proposing to build a 7 million gallon per day treatment plant for Basin Creek Reservoir. Butte-Silver Bow's Water Utility Division manager stated that additional water delivery capacity is currently needed for Butte to meet peak spring and summer demands and for possible future population growth. The project would consist of the design and construction of a new water treatment plant that employs a three step process. The raw water would be treated using enhanced coagulation for color, turbidity and Total Organic Carbon The next step would be filtration for finished turbidity removal followed by disinfection using chlorine. The plant would be fitted with sludge removal and handling facilities. This proposal is documented as Alternative 1 in the 2012 Butte-Silver Bow Water Master Plan and is consistent with the Basin Creek Reservoir water treatment plant upgrade alternative detailed in the 2007 BAO Draft Conceptual Restoration Plan. NRDP determined that the project replaces lost surface water and groundwater, and is technically feasible since it may be accomplished with proven and readily available technologies. Given the range of alternatives for Butte water supply, it is also cost effective. Butte-Silver Bow Chief Executive Paul Babb requested funding for this project at the June 26, 2012 meeting of the BNRC with a follow up request in a letter dated July 3, 2012.

2.5 Storm Water Controls

A total of ten project ideas with a storm water component were received from the public as shown in Appendix A. Below is a summary description of the ten proposed ideas.

Public idea #20 involves using natural means of controlling storm water run-off from Butte Hill towards Silver Bow Creek, including topographical analysis and manipulation and planting vegetation that would slow runoff. Revegetation projects are proposed in the Waste Area Improvements/Revegetation section of this plan, and therefore this idea will not be considered further as a stand-alone idea in this plan.

Public idea #30 involves constructing a storm water basin just before the confluence of Blacktail Creek and Silver Bow Creek, and maintaining the pond as a fishing resource. Ongoing remedial activities known as storm water "best management practices" call for an iterative process to control storm water, and this area could be the site of future remedy improvements. It should also be noted that storm water from the Butte Hill often exceeds the copper and zinc toxicity levels for aquatic life, so using a storm water basin as a fishing pond is not practical at this time. Therefore this project idea will not be considered further in this plan.

Public Idea #32 would construct a storm water system for the town of Rocker. The storm water system would consist of curb and gutter, drain pipes and retention ponds. It is typically a normal government function for municipalities to design, construct and manage storm water systems. Also the BNRC has the desire to focus the Butte Area One restoration efforts in the injured area. For these reasons, this proposal will not be evaluated further in this plan.

Public ideas #43 and 44 were a request to mitigate a storm water discharge issue located on a private lot south and west of the KXLF TV station and Summit Beverage. A culvert that drains storm water off Butte Hill discharges to the property and the discharge then drains freely across the property. Public idea #62 was also a request to mitigate storm water issues located on private property located on South Alabama Street. Issues of point source storm water discharge should be addressed under BPSOU remedial actions; therefore, these project ideas will not be considered further in this Plan.

Public idea #55 is to construct a storm water collection system, including curbs and gutters, in the Greely Area. For the same reasons cited for idea #32, this project idea will not be considered further in this plan.

Public idea #66 calls for planting native grasses, shrubs, and trees around the storm water ditch and pond at the south end of Utah Avenue near the Blacktail Creek walking trail. Also, plantings would be performed at other storm water outlets discharging water into Blacktail Creek. Both Butte-Silver Bow and the BNRC have proposed tree and riparian vegetation plantings as part of mine waste area and stream restoration projects in this plan. This idea is considered a sub-component of those proposed projects, so it will not be considered as a standalone idea in this plan.

Public Ideas #69 and 70 proposed modifying the storm water drainage areas at the baseball fields and children's play areas on Caledonia Street and Missoula Avenue through culvert installations and vegetation plantings to prevent storm water and sediments from collecting on the fields. Butte-Silver Bow officials toured the site once this problem was brought to their attention and provisions were made to include these areas as planting sites for the 2012 tree planting project approved by the BNRC. Additional efforts will likely be required to fully

correct this problem, and Butte-Silver Bow will address the issues under the curb and gutter program that are part of remedial activities. Therefore these projects will not be considered further in this restoration plan as stand-alone ideas.

2.6 Recreation

A total of 21 ideas with a recreation component were received during the BNRC's public solicitation process. Of the 21 ideas, 13 (as shown in Appendix A) do not meet the NRDP legal criteria and cannot be considered for restoration funding. These projects generally involve constructing infrastructure (a new carousel, ball fields, etc.) which do not meet the legal threshold criterion of restoring or replacing the injured natural resources i.e., to alluvial groundwater and surface water of Silver Bow and Blacktail Creeks, nor do they replace a lost service that the injured natural resources provided. Several ideas were submitted involving trail systems, but only those ideas for which the trails would provide access to recreation involving surface water would meet the legal threshold criterion since the Butte Area One claim was specific to surface water and groundwater resources. Below is a summary description of the eight remaining proposed ideas to implement a restoration alternative with a recreation component relating to Butte Area One.

Public ideas #3 and 67 are similar and involve modifying a shallow pond and the channel of Blacktail Creek near the Butte Chamber of Commerce to create a fishing pond. The pond would be deepened to at least 20 feet and stocked with native trout. Material excavated from the pond and nearby creek banks are likely contaminated with metals and could require disposal in the mine waste repository. If implemented, this project would need to be coordinated with a project in the mine waste removal category to remove contaminated soils and sediments. The proposal also builds on other area public resources including the nearby trail system which provides access to Blacktail and Silver Bow Creeks.

Public idea #33 involves restoring approximately 230 acres owned by Butte-Silver Bow. This property is bordered by Little Basin Creek Road, Beef Trail Road, and Humbug Drive. This area would be enhanced to protect downstream fisheries, while providing fishing, archery deer hunting and waterfowl hunting opportunities for the public. Ideas for restoring this acreage include: construction of a storm water retention pond to reduce sedimentation to Grove Gulch Creek, fencing, weed control, and construction of a parking lot on the west portion of the property. This idea would involve coordination with Butte-Silver Bow.

Public idea #37 proposes restoring an approximate 52 acre wetland into an urban bird sanctuary, avian park, and water recreation area. The wetland is located just south of Interstate 90 and west of Lexington Avenue. This area is privately owned and public access is limited. The proposal seeks to transfer private land parcels to Butte Silver Bow County, and to clean up debris and wastes in the wetland area, to remove possible mine wastes and, then to convert the area into a public park that would provide bird watching and picnicking opportunities. The wetland area is a significant surface water resource within the BPSOU, which would be improved through restoration; however, the wetland currently appears to be naturally functioning quite well. The proposal includes a technically feasible work plan and a cost effective budget. This project could possibly be coordinated with the Butte-Silver Bow stream restoration

idea #73. The boating/kayaking component of this project is likely not feasible because of public safety concerns associated with the soft bottom of the pond. Also, provisions for waterfowl protection during critical nesting periods would need to be incorporated into a project design.

Public idea #48 would construct a fish pond on Grove Gulch located west of the Copper Mountain Park. The fishing area would also incorporate bike trails connected to other area trail systems. The pond would be designated for children and would be stocked annually with trout. The surrounding area would be restored to a pre-disturbance condition. An existing pond in Grove Gulch could be improved by this proposal. Improvements in Grove Gulch could also improve flows in Silver-Bow Creek and could remove barriers to fish passage. Similar to idea #33, this proposal would involve coordination with Silver-Bow County, Montana Fish, Wildlife and Parks, and possibly private land owners.

Public idea #57 calls for transforming the Alice Pit into a recreation and fishing area. The pit would be re-contoured, partially backfilled, lined, and filled with water from Moulton Reservoir. Native fish would be planted in the pit lake and the surrounding area would be revegetated. A walking trail would be installed on the outer rim of the pit which would connect the scenic trail already on the Alice Knob to the walking trail which now ends at the Granite Mountain Memorial site. The Alice Pit area has already been addressed by remedy, and this proposed restoration effort could undermine the remedy. Also, this project does not provide a direct connection to restoring the injured natural resources of Butte Area One. For these reasons, this project will not be considered.

Public idea #65 would develop a fishing pond and swimming area behind the Butte Plaza Mall. There is no associated cost, ownership, or technical information associated with this proposal and feasibility is unknown. Because this area is outside the Butte Area One boundary and since other recreation ideas involving fishing ponds are more fully developed, this idea will not be considered further in this restoration plan.

Public idea #76 would connect existing trails in the Butte Chamber of Commerce area to other trail systems leading to Ramsay along Silver Bow Creek. Currently the Greenway Service District is working with Butte-Silver Bow and ARCO to complete and improve the trail systems in this area. Because other entities may fund improvements associated with remedy in the Silver Bow Creek corridor between Butte and Ramsay, this idea will not be considered further in this restoration plan.

Public idea #70, which was an idea submitted as a terrestrial project proposal during solicitation for such type projects under the UCFRB terrestrial/aquatic solicitation in May of 2012, was considered by the BNRC as specifically requested by Butte-Silver Bow. In this proposal, which was submitted by Butte-Silver Bow, is the request to purchase and permanently protect as open space a 225 acre tract of land on Timber Butte. The Timber Butte tract of land is located in the head of the Little Basin Creek drainage and contains diverse terrestrial habitat. The land borders nearby public land and public facilities including the Grove Gulch area and Copper Mountain Sports Complex. Acquisition of the land would permanently protect the natural features of the land and open space while providing connectivity to other public resources. A similar replacement project calls for purchasing approximately 252 acres of land on

the East Ridge from the Continental Public land Trust and designating the area as public open space.

2.7 Small/Miscellaneous Projects

A total of 15 ideas which involve education, research, community gardens, and energy were received from the public in April of 2012. These ideas did not fit into any other idea category. Of the 15 ideas, seven (as shown in Appendix A) do not meet the legal criteria of restoring or replacing the injured resources (alluvial groundwater and surface water) of Butte Area One, or replacing a lost service that the injured resource provided, so they cannot be considered for restoration funding. Of these projects, five involved community gardens, two involved education, and one involved energy. Below is a summary description of the eight remaining proposed ideas, and Section 3 discusses the small projects proposed in a restoration alternative.

Public idea #5 proposes to educate all 8th grade students on watershed and revegetation issues in the Butte-Silver Bow area, possibly with cooperation from Montana Tech. This idea is duplicative of the currently NRDP funded Clark Fork Watershed Education Project mission, and therefore this project idea will not be considered further in this plan.

Public idea #9 would involve removal of landscaped grasses around the Maroon Activity Center and replacement of the grasses with "desert scaping" that does not require irrigating. Desert scaping would involve installation of weed barrier, decorative rock and gravel, and arid climate trees and shrubs. The desert scaping would reduce demand on Butte's domestic water system. The BNRC expressed concerns about spending public funds to improve private property and were reluctant to consider this idea further in this plan because it offered limited public benefit.

Public idea #35 calls for the purchase of approximately 2,185 acres of ranch land north of Ramsay. The land would be acquired as a replacement of lost or injured resources in Butte Area One. The property contains large swales made up of grassy meadows like those that could have existed in Butte Area One before development. As cited earlier in this document, this area is distant from the injured area, and does not replace lost surface water and groundwater resources; therefore, this proposal will not be considered further.

Public idea #40 proposes using alternative irrigation water sources at several mine yards that have been redeveloped to provide public recreation and open space opportunities. The project would complete a study to determine if a clean water source would be available to drill a well to irrigate reclaimed mine yard areas. If clean water was able to be utilized on-site the project would drill and develop an irrigation system in the mine yards. Using on-site wells to irrigate the mine yards would reduce reliance on Big Hole River and other municipal water sources. The technical feasibility and cost effectiveness of the idea however is unknown. This project was not considered by the BNRC during discussions, and therefore is not carried forward.

Public idea #45 proposes a pilot project which would educate 500 to 1,000 Butte residents on how to implement water and soil conservation methods in their homes and

businesses. The workshops and demonstrations would cover: rainwater catchment, water conservation kits, community composting, and demonstrations of native shelter belts and xeriscaping. This project was not discussed in depth by the BNRC, and therefore is not carried forward.

Public idea #74 is to establish a watershed stewardship program to educate and engage Butte area landowners in restoration of Silver Bow Creek through: providing information, training and incentives for installing native landscapes; rain gardens; reducing turf area; controlling run-off; marking storm drains; providing proper disposal of household hazardous wastes; and, other activities that mitigate urban and industrial impact on water quality. This project was not considered by the BNRC during discussions, and therefore is not carried forward.

Public idea #77 calls for installation of public education signage with specifications, data, and other information at trails, streets, and restored sites along Silver Bow Creek. Signage along the Butte Area One trail system is currently being managed by the Greenway Service District and funded with restoration dollars. Therefore this project idea will not be considered further in this plan.

Public idea #78 would perform a contaminant transport evaluation of the hydro-dynamic devices being installed by the BPSOU responsible parties in the MSD system to remove sediment from storm water. Operation and maintenance of the hydrodynamic devices, as well as efficacy evaluations, are currently the responsibility of ARCO and the other BPSOU responsible parties, and are incorporated under the BPSOU remedial actions; therefore, this project idea will not be considered further in this restoration plan.

Public idea #84 would involve funding Montana Tech to conduct research on potentially backfilling the Berkeley Pit with slag and contaminated mine wastes. The emphasis of the study would be on geochemical reactions between pit lake water and potential backfill material. At the current time, any proposed scenario to backfill the Berkeley Pit would interfere with the Mine Flooding Operable Unit actions. ARCO and Montana Resources are responsible for managing the Berkeley Pit site, and the use of limited restoration dollars to conduct research on potential remedial solutions would not be prudent. Therefore, this project idea will not be considered further.

3 Restoration Project Alternatives

Restoration alternatives discussed in this section are a combination of the projects discussed in Section 2. The "no action" alternative is also discussed to provide the baseline against which restoration alternatives are evaluated.

Each alternative represents a restoration plan based on technically feasible projects, which restore injured natural resources or services associated with those resources within and near Butte Area One. The preferred alternative, which is identified as the "BNRC Restoration Recommendation" is described in Section 3.2. Other restoration alternatives are identified and described in Section 3.3 and 3.4. Section 4 provides a comparative analysis of alternatives according to the legal and policy criteria outlined in Section 1.4, with the conclusions of the

analysis summarized in Section 5 of this Plan. The BNRC Restoration Recommendation is the alternative that the BNRC and NRDP believe delivers the most benefit to the injured alluvial groundwater and surface water of Butte Area One in a cost effective manner while incorporating the public participation process.

3.1 No Action Alternative

Superfund requires that a "no action" alternative be considered. The no action alternative is the basis against which other restoration alternatives are compared. Under the no action alternative, no additional restoration would take place in Butte Area One and impacts to surface water and groundwater quality from contaminant transport would continue. Human and ecological health risks from contaminated environmental media would remain and the landscape would stay the same. Because no additional restoration would take place in Butte Area One, the cost of the no action alternative would be \$0. The No Action Alternative is not preferable because it does nothing to restore the injured resource and it does not comply with the BNRC legal and policy criteria for the use of restoration monies described in Section 1 of this Plan.

3.2 BNRC Restoration Recommendation

The BNRC Restoration Recommendation is a product of two years of BNRC work and the public process. As a result of the public involvement process, proposed restoration projects which complied with superfund legal criteria were evaluated by the BNRC for technical feasibility and cost effectiveness. These included projects proposed by Butte-Silver Bow, and those proposed by the NRDP in the 2005 Silver Bow Creek Watershed Restoration Plan and the 2007 BAO Draft Conceptual Restoration Plan. Projects determined to meet both the legal and BNRC derived policy criteria were recommended for funding in this alternative. In many cases, projects from the seven different restoration categories complement each other, potentially increasing their effectiveness and the resulting benefit to Butte Area One injured resources.

3.2.1 Restoration of the Upper Silver Bow Creek Corridor

The BNRC Restoration Recommendation calls for the removal of mine wastes left in place along the historic floodplain of Silver Bow Creek through Butte Area One. Leaving these wastes in place was by far the greatest concern expressed by the majority of the citizens that responded during the public solicitation process. These wastes have been identified as the primary sources supplying contaminants of concern to the alluvial groundwater and surface water resources within the historic Silver Bow Creek corridor. These wastes include the Parrot Tailings, Diggings East, Northside Tailings and other isolated areas of mine wastes in the Blacktail and Upper Silver Bow Creek floodplains. The BNRC Restoration Recommendation would remove and permanently dispose of the mine wastes and contaminated materials in an environmentally protective manner. The removal areas would then be restored to naturally functioning open spaces or other beneficial end uses.

The objectives of removing mine wastes left in place in Butte Area One are to eliminate known sources of heavy metal contamination to alluvial groundwater and surface water; to restore the area to a beneficial end use; to enhance the area riparian corridors; and to improve the

quality of the fishery in Blacktail and Upper Silver Bow Creeks. Response actions to date have not addressed removal of mine wastes in these areas, and because of the on-going injury to ground and surface water resources caused by the wastes, removal was identified as a priority in the 2007 BAO Draft Conceptual Restoration Plan as well.

Mine waste removal is both a technically feasible and cost effective means of achieving the objectives stated in this proposal. The work could be performed using traditional construction methods with readily available labor and equipment. Mine waste removal also complements other projects proposed in the restoration alternative by providing the ground level work for further revegetation, stream restoration, and recreation area improvements.

Because this restoration could cost as much as \$30 million and because of the large number of other important projects to be accomplished using Butte Area One funds, the BNRC Restoration Recommendation would allocate \$10 million for restoration activities in the Upper Silver Bow Creek corridor and requests a match from other sources to complete the project. Restoration activities could include land shaping and contouring; constructing sediment controls; waste removals, importing clean soils and soil amendments; revegetating disturbed areas; and replacing recreational or public facilities that would be eliminated incidental to waste removal activities. The BNRC prefers that the cost of waste removal be funded by other sources and not with Butte Area One restoration settlement monies.

The cost for removing the Parrot Tailings was estimated by the NRDP in the 2007 BAO Draft Conceptual Restoration Plan and in the "2011 Cost Estimate for the Removal of the Parrot Tailings" prepared by Montana Tech and the Montana Bureau of Mines and Geology (MBMG). The DCRP alternative analyzed removal of 666,000 cubic yards of wastes to the Butte Mine Waste Repository at a total cost of \$20.2 million, with \$8.7 million estimated for demolition, reconstruction or relocation of the Butte-Silver Bow Shop Complex currently located on top of the waste area.

The 2011 report by Montana Tech evaluated the costs of both truck hauling and slurry transport of tailings to multiple disposal sites (Butte Mine Waste Repository, Berkeley Pit, and Yankee Doodle Tailings). It is important to note that neither Montana Tech nor the State of Montana consulted with ARCO and/or Montana Resources in the finalization of this report, and the waste disposal options have not been reviewed nor approved by either corporation. This report relied on new contaminated volume estimates for calculating project costs and included the past \$8.7 million estimate for removing/relocating the Butte-Silver Bow Shop Complex. Transportation and disposal of tailings and the native material under the tailings by slurry pipeline in the Berkeley Pit was the least expensive estimate for \$12.9 million and hauling waste by truck to the Butte Mine Waste Repository the most expensive estimate for \$15.3 million. In 2009, the NRDP commissioned the MBMG to conduct a thorough investigation on the extent of the Parrot Smelter wastes. As a result the volumes of Parrot Tailings and contaminated soils were revised to approximately 320,000 cubic yards with 750,000 cubic yards of slag and granitic fill identified as clean material.

The cost of disposal of the Diggings East wastes and the Northside Tailings was estimated in the 2007 BAO Draft Conceptual Restoration Plan at \$3.5 million. The estimate was

based on excavation and truck hauling of approximately 113,800 cubic yards of tailings and contaminated soils to the Butte Mine Waste Repository. Most of land associated with the Diggings East area is privately owned and arrangements would have to be made with these landowners before any removal action could take place.

The restoration of the Upper Silver Bow Creek corridor, as provided above, will become part of a more definitive restoration plan that will be developed by the NRDP before the ongoing BPSOU Consent Decree negotiations are concluded. That plan will be funded with up to a \$10 million allocation provided for in this section and, it is envisioned, from other funding sources. The more definitive plan, whether or not other sources are found to contribute to its funding, shall be treated as a "significant, substantial change" in this *BAO Restoration Plan* for the purposes of Section 6, below, and will be subject to the same review and public comment steps before its final approval by the Governor as provided for in Section 6.

3.2.2 Waste Area Improvements/Revegetation

Several of the waste area improvement/revegetation restoration ideas discussed in Section 2 would be implemented by this alternative. The restoration ideas for waste area improvements are technically feasible and cost effective. They also complement previous response actions in Butte Area One by covering waste areas with additional plant growth media and by revegetating open spaces. A result of successful revegetation of waste areas and areas surrounded by wastes would be the reduction of sediment discharge into surface water bodies. The project would also promote the broad ecosystem health concept of surface water protection identified in the 2012 BAO Process Plan.

This project would include implementing the soil amendments, placement of additional soil, seeding, soil testing, and tree/shrub planting proposed by both the NRDP and Butte-Silver Bow projects. The technical feasibility of these project components is likely high because these proposed actions would utilize standard reclamation technologies and construction practices; materials and equipment required to implement the projects are readily available; and, the chance of success is high. They are also cost effective, because of the commercial availability of topsoil, fertilizer, mulch, seed and live plants. The projects will be effective long-term when plant production in the treated areas becomes self-sustaining. A key component of this alternative is that clean imported soils will enhance the existing, in-place soil properties in areas of greatest need in and around Butte Area One and on the Butte Hill. Plant communities will thereby be more sustainable than if left in areas of thinner, poor structured soils. The exact locations for soil placement and amendments would be decided with BNRC input and implemented in conjunction with ongoing Butte-Silver Bow work over a 5 to 10 year period.

The BNRC Restoration Recommendation would also directly fund two public ideas, #50 and 56, and would indirectly fund six public ideas, #4, 14, 15, 23, 39, and 64, of the 11 public ideas involving waste area improvements summarized in this plan. Public ideas #14, 15, 23, and 64 involve additional soil placement and revegetation in areas which overlap with the NRDP and Butte-Silver Bow proposals. Integration of these ideas will provide enhanced cost effectiveness. The public ideas which improve soils and establish vegetation have the attributes of technical feasibility and cost effectiveness that are similar to the NRDP and Butte-Silver Bow proposals.

Public idea #56 involves a small scale orchard and greenhouse production of plants, test plots, and field demonstration of sod and vegetation mat technologies. The BNRC believes it is advantageous to provide funding for continued use of the Montana Tech plant nursery and believes technical assistance from Montana Tech is beneficial to ongoing revegetation efforts on the Butte Hill.

Under the BNRC Restoration Recommendation, \$6 million would be allocated to restoration projects that would improve previously capped mine waste areas as well as mine waste areas in the BPSOU that did not exceed action levels for lead and arsenic and therefore were not reclaimed. Also, mine waste areas that are conducive to contouring or consolidation to blend the capped area in with the natural topography and to reduce runoff will be considered where feasible. The cost of the alternative would be allocated between the project ideas as shown in Table 1. The funding levels shown in the table reflect the cost and technical effectiveness of the ideas and budgetary constraints. NRDP and Butte-Silver Bow proposal funding is based on a detailed scope of work and estimates for materials, labor, and equipment. Funding for public idea #56 (orchard and greenhouse projects) is less than the proponents estimated cost because of budgetary constraints. Funding for public idea #50 (Parrot Mine area tree planting) would be dependent on land owner agreements.

Table 1 BNRC Restoration Recommendation waste area improvement/revegetation funding summary

Idea	Proposed Funding (\$)	Proposed Years of Work
Butte Area One DCRP: soil amendment, placement, and seeding (100 acres)	2,714,000	2013-2019
Butte-Silver Bow soil testing and placement, tree and shrub planting	2,080,000	2013-2019
Public idea #50, revegetate Parrot Mine area	206,000	2014
Public idea #56, Montana Tech forb and shrub project	1,000,000	2013-2020
Total	6,000,000	

3.2.3 Stream Restoration

The stream restoration component of the BNRC Restoration Recommendation calls for the implementation of a study, which is referred to as "Butte-Silver Bow beneficial use study" in Table 2, as proposed by Butte-Silver Bow to identify restoration needs and the "maximum beneficial use" for multiple water bodies within Area One. Up to \$300,000 would be allocated for this study that would involve the evaluation of soil toxicity, ground and surface water toxicity, property ownership and water rights, zoning and growth policy status, and potential site improvements. The maximum beneficial uses for each water body may include stream restoration, revegetation, mine waste removal, recreation, water systems improvements, and storm water controls. Specific improvement recommendations for each water body would be proposed at the end of the study. Public idea solicitation has identified a general need for

restoration and riparian habitat improvements in the Upper Silver Bow Creek corridor, in sections of Blacktail Creek, and its smaller tributaries. The project would improve habitat in the reach of Silver Bow Creek within Butte Area One (and the tributaries which contribute to the water quality and quantity in Silver Bow Creek) by establishing woody vegetation where insufficient riparian habitat currently exists. Riparian habitat improvements would be coordinated with waste removal and other restoration activities in the Silver Bow Creek corridor.

The BNRC Restoration Recommendation would allocate \$4 million to stream restoration projects. The cost of the projects would be allocated as shown in Table 2. The funding levels shown in the table reflect the cost and technical effectiveness of the ideas and budgetary constraints.

Table 2 BNRC Restoration Recommendation Stream restoration projects funding summary

Idea	Proposed Funding (\$)	Proposed Years of Work
Surface Water Beneficial use study	300,000	2013
Upper Silver Bow Creek and tributaries restoration and Riparian habitat improvements	3,700,000	2013-2016
Total	4,000,000	

3.2.4 Municipal Water System Improvements

The original Butte City Water Company was a privately owned enterprise. The City Water Works was located in Butte Area One on the south bank of the confluence of Blacktail and Silver Bow Creeks at Colorado and De Smet Streets. This facility employed a series of shallow wells, most under artesian pressure, to supply water to the mining operations and the Citizens of Butte. By 1893 this shallow groundwater was unfit for human consumption prompting the City to enter an agreement with the Butte City Water Company "to furnish the City of Butte and the inhabitants thereof with water from its reservoir in Basin Gulch and that no water from any seepage or water from any of the creeks on the flat shall be pumped into the said City for consumption or use."

For over a century, the Basin Creek Reservoir provided potable water to Butte residents with chlorination the only treatment required. However, The Montana Department of Environmental Quality recently revoked the "filtration waiver" for this water system. At the June 26, 2012 BNRC meeting, Butte-Silver Bow Chief Executive Paul Babb addressed the council and requested that they allocate "at least \$10 million" from the BAO restoration fund toward construction of a new water treatment plant for the Basin Creek water system. The request was documented in his letter to the council dated July 3, 2012.

The BNRC Restoration Recommendation would allocate \$10 million to Butte-Silver Bow for the construction of a new Basin Creek Reservoir water treatment plant as proposed by the

Butte-Silver Bow Chief Executive. Water from this new facility should meet the current state and federal drinking water quality standards, thus allowing the county to continue using Basin Creek as a municipal water source. The treatment of Basin Creek water is technically feasible since it can be accomplished with proven and readily available technologies. Given the range of alternatives for Butte water supply, it is also cost effective.

3.2.5 Storm Water

The public ideas submitted with a storm water component will be primarily addressed by other projects proposed in this plan. One idea did not meet the NRDP policy criterion excluding projects considered normal government function, and the remaining ideas should be accomplished through on-going remedy actions. Because other regulatory authority requires that storm water issues be addressed, the BNRC is proposing that no funds from the Butte Area One settlement be allocated directly to storm water projects under the BNRC Restoration Recommendation. Although no funds have been allocated to this category, because of its importance it remains in the plan as a place holder for potential future funding of projects dealing with critical storm water needs.

3.2.6 Recreation

The members of the BNRC believe that restoration projects executed properly will consequently lead to opportunities for recreation. Several ideas received through the public solicitation process had worthy recreational components and would replace the opportunities lost due to the impacts of mining on the surface waters of Silver Bow Creek and Blacktail Creek and the groundwater in Butte Area One. However, at this time the BNRC has deferred from endorsing any specific recreation project. Instead the council proposes reserving \$1 million for this restoration category, with the intention that these funds would be spent to enhance the recreational components after the significant restoration actions in the Upper Silver Bow Creek corridor have been specified and preliminarily designed. At that time, the council and staff will reevaluate potential projects like the fishing pond by the Chamber of Commerce, the bird sanctuary proposal as well as the proposals to acquire private lands to provide public open spaces on Timber Butte and the East Ridge. These efforts will be coordinated with the Butte-Silver Bow Parks and Recreation Department and Montana Fish, Wildlife and Parks. Long term operation and maintenance responsibilities and costs must be addressed prior to funding any recreational facility. The funds dedicated to this category should be spent or allocated to specific recreational projects no later than the end of 2016.

3.2.7 Small/Miscellaneous Projects

The BNRC Restoration Recommendation would allocate \$1 million toward implementing future small/miscellaneous projects. The maximum amount of funding for any small project would be \$100,000. Beginning in the spring of 2013, the BNRC would make a call for project ideas from the public and ideas submitted would be evaluated by the BNRC and NRDP staff. Consideration of such projects may continue through 2016 by which time all of the money in this account should be spent or allocated to specific projects. A match of funds would be strongly encouraged under this alternative. At this point, none of the public restoration

project ideas are specifically earmarked to receive funding through the small/miscellaneous project reserve.

3.2.8 BNRC Restoration Recommendation Cost Summary

As of December 31, 2011, the approximate balance of the Butte Area One Restoration Fund was \$32,050,000. Table 4 provides a summary of how the available funding would be allocated to projects proposed under the BNRC Restoration Recommendation.

Table 3 BNRC Restoration Recommendation Cost Summary

Project Category	Category Allocation Total (\$)
Restoration of the Upper Silver Bow Creek	
Corridor	10,000,000
Mine Waste Area Restoration/Revegetation	6,000,000
Stream Restoration	4,000,000
Municipal Water System Improvements	10,000,000
Storm Water	0
Recreation	1,000,000
Small/Miscellaneous projects	1,000,000
Grand Total	32,000,000

3.3 Restoration Alternative 1

Restoration Alternative 1 corresponds to Alternative 1 in the NRDP's 2007 Draft Conceptual Restoration Plan. However, this revised alternative takes into account more recent information on waste volumes in the Parrot Tailings area. This alternative would remove wastes left in place in Butte Area One. The general components, which total \$32 million, are:

- \$20 million for removal of the Parrot Tailings and the Butte-Silver Bow Shop Complex;
- \$5 million for the removal of the Diggings East and Northside Tailings areas and revegetation/restoration of these areas;
- \$1 million for waste removal in the Butte Chamber of Commerce area; and
- \$6 million for waste cover improvements and revegetation on Butte Hill.

3.3.1 Parrot Tailings Removal

The volume of tailings to be removed in the Parrot Tailings area is estimated at 320,000 cubic yards with the thickest sections of waste underlying the Butte-Silver Bow Shop Complex. Removal of these sections of the Parrot Tailings will necessitate the demolition of the shop complex. Backfill requirements of the approximate 37-acre area excavation area would be based

on the final land use. In addition to the shop complex, there is open space and a ball field located at this site.

The cost for removal of the Parrot Tailings and placement of the tailings in the Butte Mine Waste Repository was estimated at approximately \$13 to \$20 million. This cost included site demolition of the six shop buildings and relocation and reconstruction of the shop complex.

3.3.2 Diggings East and Northside Tailings Removal

The Diggings East, a 19-acre area, and a 10 acre area known as Northside Tailings, would be removed and disposed of by Restoration Alternative 1. The area would be revegetated and restored to a park like area. The combined volume of these tailings is estimated to be 113,800 cubic yards. Land purchase of private lands may be necessary. The wastes would be disposed of in the Butte Mine Waste Repository. The excavation site would then be brought back to grade and revegetated. Estimated total cost of this restoration action is approximately \$5 million.

3.3.3 Butte Chamber of Commerce Tailings

Restoration Alternative 1 would also target the removal and disposal of areas of mining wastes near Blacktail Creek in the Butte Chamber of Commerce area that might not be removed by remedy. The volume of these wastes has not been accurately determined, however, for costing purposes this action is estimated at approximately \$1 million.

3.3.4 Waste Area Improvements

Similar to the BNRC Restoration Recommendation, this Alternative 1 would implement the waste area improvements idea of importing clean soil and soil amendments to enhance reclamation on existing waste covers on the Butte Hill and other reclaimed waste areas. Soil amendments may include mulch and fertilizer. The additional growth medium would promote sustainable plant growth which is likely to reduce erosion and the load of sediments that reach surface waters of Butte Area One. Alternative 1 would allocate \$6 million for delivery and placement of clean fill and soil amendments. Native grass, forb, tree and shrub species would be reestablished in the treated areas.

3.3.5 Restoration Alternative 1 Cost Summary

The total estimated cost of Restoration Alternative 1 is \$32 million.

3.4 Restoration Alternative 2

Restoration Alternative 2 is a "replacement alternative." It does not directly restore the injured groundwater in BAO nor does it provide additional protection to the surface water of Silver Bow and Blacktail Creeks. Rather, this option aims at replacing the beneficial uses of the resources that were injured, mainly drinking water. The restoration Alternative 2 in this plan is similar to Alternative 2 from the 2007 BAO Draft Conceptual Restoration Plan, but revises the

alternative to account for components that have been funded since 2007. The general components of Alternative 2 are:

- \$17 million funding for a new Basin Creek water treatment plant;
- \$5 million for improvements to the upper and lower Basin Creek dams;
- \$5 million for replacement of 27,000 feet of the Basin Creek water transmission line; and
- \$5 million funding for waste cap improvement/revegetation.

3.4.1 Basin Creek Water Treatment Plant

Butte-Silver Bow has historically consumed up to seven million gallons of water per day from the Basin Creek source which was under a filtration treatment waiver. New drinking water regulations have resulted in the revocation of the filtration waiver and Butte-Silver Bow must begin filtration if the Basin Creek source is to be used as a drinking water source in the future.

The project would consist of the design and construction of a new 7-million gallon per day water treatment plant that employs a three step process. The raw water would be treated using enhanced coagulation for color, turbidity and total organic carbon removal. The next step would be filtration for finished turbidity removal followed by disinfection using chlorine. The plant would be fitted with sludge removal and handling facilities. Total cost of this plant is estimated at \$17 million. Under Alternative 2, the entire \$17 million would be allocated to construction of the new water treatment plant.

3.4.2 Basin Creek Dam Improvements

Restoration Alternative 2 would allocate \$5 million to Upper and Lower Basin Creek Dam improvements. The Upper Basin Creek Dam was constructed in 1898 as a rock-filled timber crib dam. In 1907 a concrete core wall was constructed upstream of the cribbing and earth fill was placed around the cribbing and core wall. The dam was partially breached in 1981 by removing a portion of the embankment and core wall to address dam safety concerns. The dam in its current state is not stable and does not provide any significant water storage. However, it does reduce the sediment loading into the lower dam. In order to stabilize the dam in its current breached condition, Butte-Silver Bow is proposing the following improvements:

- Buttressing the downstream side of the existing dam embankment with roller compacted concrete.
- Protect the existing breach channel with grouted rock.
- Minor improvements to the existing spillway, outlet channel and stilling basin.

These improvements are intended to preserve the integrity of the existing structure and will not return the upper dam to its full water storage capacity.

The Lower Basin Creek Dam is a rock masonry arch that was constructed in the 1890's. In 1913 further improvements were made which consisted of buttressing the lower face of the dam with concrete and raising the crest of the dam to its current elevation of 5873 feet. In the 1930's earth fill was installed on the downstream face to protect the concrete buttressing. The last improvements were made in 2006 to meet current dam safety requirements. These improvements included the construction of a new spillway and rehabilitation of the outlet works and intake piping.

In June of 2010 heavy precipitation in the drainage caused the dam to overtop and considerable seepage was observed through the dam crest causing significant erosion. The eroded embankment material was replaced, but the dam is currently being operated at 10 feet below its full pool elevation to prevent the seepage and erosion from re-occurring in the dam crest. The proposed improvements for the lower dam to increase its useful life and allow it to store at its full pool capacity include:

- Removal of the existing dam crest and replacement with a new concrete crest.
- Replacement of the concrete lining on the upstream face of the dam.
- Raising the spillway.
- New concrete abutments and toe drains.
- A new stilling basin and outlet improvements.

3.4.3 Water Transmission Line Replacement

Restoration Alternative 2 would allocate \$5 million for replacement of 27,000 feet of the Basin Creek water transmission line. The new transmission main will replace the existing aging 24-inch steel pipeline between the dam and the location of a new water treatment plant which is proposed to be located in the industrial park at the south edge of Butte. The project will consist of 27,000 feet of new 24-inch pipe which will convey water from the lower dam to the new water treatment plant. The project would also include new pipe joints; new blow-off piping and valves; construction of new air release/vacuum relief vaults; and, rehabilitation of infrastructure impacted by construction.

3.4.4 Waste Area Improvements

Similar to the BNRC Restoration Recommendation and Alternative 1, Alternative 2 would implement the waste area improvements idea of importing clean soil and soil amendments to enhance reclamation on existing waste caps and other reclaimed waste areas. Soil amendments may include mulch and fertilizer. The additional growth medium would promote sustainable plant growth and reduce sedimentation to Butte Area One surface water. Alternative 2 would allocate \$5 million for delivery and placement of clean fill and soil amendments. Native grass, forb, and shrub species would be reestablished in the treated areas.

3.4.5 Restoration Alternative 2 Cost Summary

The total estimated cost of Restoration Alternative 2 is \$32 million.

4 Comparative Analysis of Restoration Alternatives

The purpose of this section is to compare the relative merits of each restoration alternative presented in this Plan. The alternatives are compared to both legal criteria and policy criteria as defined in Chapter 1. Table 4 presents the comparative analysis of each alternative against legal and policy criteria. The alternatives considered in this analysis are:

- The No Action Alternative.
- BNRC Restoration Recommendation: product of the public participation process and BNRC working sessions. Includes the restoration of the Upper Silver Bow Creek Corridor, improvements to the municipal water system, mine waste cover/revegetation improvements, stream restoration, small/miscellaneous restoration projects and recreational improvements.
- Restoration Alternative 1: remove wastes in Butte Area One which have not previously been addressed by Superfund remedy. The alternative would also allocate funds to improve waste areas by soil cover and revegetation.
- Restoration Alternative 2: primarily a replacement alternative for Butte-Silver Bow water supply, but it also includes the allocation of funds for waste cap improvements and revegetation.

4.1 Technical Feasibility

The No Action Alternative is technically feasible; however, it will not meet the goals of restoring the groundwater and improving/protecting the surface water resources of Butte Area One, nor would it replace any of the services that could be provided by the injured natural resources. Because of this, the No Action Alternative will not be discussed further.

The BNRC Restoration Recommendation and Alternatives 1, and 2 are approximately equivalent in terms of technical feasibility. Each alternative is based on proven technologies, construction methods, and scientific principles. The likelihood that any of the alternatives would achieve the objectives of resource protection and service replacement is relatively high.

The BNRC Restoration Recommendation is the alternative with the most diverse range of projects proposed (waste removal, waste area capping, soil amendments and revegetation, municipal water supply improvements, stream restoration, recreation, and small/miscellaneous projects), while Alternative 1 is primarily a waste removal alternative, and Alternative 2 is primarily a water supply replacement alternative. Although the range of projects proposed make

its management more complex, the BNRC Restoration Recommendation proposes only projects which are technically feasible.

4.2 Cost-Effectiveness and Cost-Benefit

Each alternative considered in this analysis, other than no action, proposes to expend all of the Butte Area One restoration monies to fund projects which protect and enhance water resources and replace services associated with those resources. The projects proposed in each alternative are cost effective because they can be accomplished with standard engineering practices, traditional construction methods, and readily available equipment and materials. The action alternatives also share elements: all three propose implementing the waste area/cap enhancement and revegetation projects proposed in the 2007 BAO Draft Conceptual Restoration Plan; the BNRC Restoration Recommendation and Alternative 2 both propose funding a Basin Creek Water Treatment Plant; while the BNRC Restoration Recommendation and Alternative 1 both propose to remove remaining wastes left in place in Butte Area One. Because of these common elements and the intent of the BNRC to use available restoration funds, the benefits which each of the elements will provide should be considered.

For example, Butte-Silver Bow's proposal to construct a new water treatment plant for the Basin Creek Reservoir system is a common component of two action alternatives. This alternative for drinking water was analyzed in the 2007 BAO Draft Conceptual Restoration Plan as Alternative 2, and given the range of options for Butte-Silver Bow's water supply it is considered cost effective. In addition to being cost effective, the Basin Creek treatment alternative would also provide benefits that other water supply alternatives do not. One benefit would be, if implemented, the Basin Creek water treatment plant would provide an additional drinking water supply that could be relied on by Butte Silver Bow if there were an interruption in Big Hole water delivery. Currently, if the supply of treated water from the Big Hole system were interrupted, Butte would only be able to draw treated water from the Moulton Reservoir system which can treat a maximum of 2 million gallons per day, far short of Butte's average consumption of over 10 million gallons per day during the summer months. Alternatives to use funding for solely upgrading the Big Hole water treatment and delivery system are not only higher cost, but do not provide the benefit of a second source of water.

The benefits of expenditures on Alternatives 1 and 2 would be narrowly focused when compared to the BNRC Restoration Recommendation because those alternatives would commit available funding to fewer projects across fewer restoration categories.

4.3 Additional Criteria

Table 4 provides a comparative analysis of all legal and policy criteria against which alternatives are evaluated. As shown in the table, on a comparative basis, the BNRC Restoration Recommendation is preferred under the following criteria.

• Recovery Period and Potential for Natural Recovery. Because the BNRC Restoration Recommendation funds additional actions across more restoration categories, including stream restoration and other actions within Butte Area One, their alternative would

enhance the recovery period and potential for natural recovery to a greater degree than the other action alternatives.

- Restoration of Injured Resources. The BNRC Restoration Recommendation funds additional actions across more restoration categories; therefore, this alternative should restore the injured groundwater and surface water resources to a greater degree than the other action alternatives.
- <u>Public Support</u>. The BNRC Restoration Recommendation is based in part on a recent, broad public participation process and incorporates many of the ideas submitted to the BNRC by the public. This criterion will be considered further based on public input received during the 30-day public comment period for this restoration plan document.
- <u>Benefits to Butte Area One</u>. When compared to other action alternatives, the BNRC Restoration Recommendation would provide more direct benefit to Butte Area One because it funds additional actions across more restoration categories, including stream restoration and other actions within Butte Area One.
- <u>Silver Bow Creek Ecosystem Health</u>. When compared to other alternatives, the BNRC Restoration Recommendation would provide more direct benefit to Silver Bow Creek ecosystem health because it funds stream restoration in Silver Bow Creek and its tributaries.
- <u>Long Term Effectiveness</u>. The BNRC Restoration Recommendation would be more effective long term because it calls for removal of wastes that would otherwise continue to contaminate groundwater in perpetuity, and it would fund stream restoration and other projects not funded by other restoration alternatives.
 - <u>Matching Funds and Cost Sharing</u>. The BNRC Restoration Recommendation specifies a greater range of cost sharing than any other alternative.
- Normal Government Function. Improvements to publically owned municipal water systems are typically the responsibility of the local government. The NRDP considers the various water system improvement projects proposed in the alternatives in this plan to augment, not replace, normal government function because communities typically rely on a combination of grant funds and user fees to fund such projects. Also these proposals are an effective way to compensate the Butte community for the pervasive and extensive injuries to the groundwater resources underlying Butte Area One that were covered under Montana v. ARCO. Butte-Silver Bow acquired the public water system in 1992. Other factors to consider in evaluating this criterion for local public water projects are the local match and ratepayer rates.

Table 4 Comparative analysis of restoration alternatives

Assessment Criteria	No Action projects based on RNR('		Alternative 2. Replacement of drinking water supply with waste/cap area improvements	
		Stage 1 Legal Crite	eria	
Technical Feasibility	All aspects of the alternative are technically feasible but does not achieve restoration objectives	All aspects of the alternative are technically feasible	All aspects of the alternative are technically feasible	All aspects of the alternative are technically feasible
Relationship of Expected Costs to Expected Benefits	No costs would be incurred and there would be no benefit	Wide-ranging benefit to BAO	Focused on waste removal	Focused on replacement of water supply
Cost-Effectiveness	Not applicable	All aspects of the alternative are cost effective; enhanced by cost matching	All aspects of the alternative are cost effective	All aspects of the alternative are cost effective
Results of Response Actions	Does not enhance or interfere with any response action	Enhances results of response actions. Does not interfere with response actions	Enhances results of response actions. Does not interfere with response actions	Enhances results of response actions. Does not interfere with response actions
Adverse Environmental Impacts	Mine waste contamination would continue to impact surface and ground water	Temporary impacts associated with construction activity	Temporary impacts associated with construction activity	Temporary impacts associated with construction activity

Assessment Criteria	No Action	BNRC Restoration Recommendation. Fund projects based on BNRC working session and public process	Alternative 1. Waste removal alternative with waste/cap area improvements	Alternative 2. Replacement of drinking water supply with waste/cap area improvements
Recovery Period and Potential for Natural Recovery	Indefinite recovery period, poor potential for natural recovery	Alternative would advance recovery period and enhance potential for natural recovery	Alternative would advance recovery period and enhance potential for natural recovery but would not directly address stream restoration	Alternative would advance recovery period and enhance potential for natural recovery but would not address recovery of groundwater or stream restoration
Human Health and Safety	No change in human health and safety	Alternative would be protective of human health and safety	Alternative would be protective of human health and safety	Alternative would be protective of human health and safety
Federal, State, and Tribal Policies, Rules, and Laws	Not applicable	Alternative is consistent with Federal, State, and Tribal Policies, Rules, and Laws	Alternative is consistent with Federal, State, and Tribal Policies, Rules, and Laws	Alternative is consistent with Federal, State, and Tribal Policies, Rules, and Laws
Resources of Special Interest to the Tribes and DOI	No protection of resources of special interest	Alternative is consistent with the State MOA with the Department of Interior and Confederated Salish and Kootenai Tribes	Alternative is consistent with the State MOA with the Department of Interior and Confederated Salish and Kootenai Tribes	Alternative is consistent with the State MOA with the Department of Interior and Confederated Salish and Kootenai Tribes
		Stage 2 Policy Crit	eria	
Restoration of Injured Resources	Alternative does not restore injured resources	Project restores injured resources and integrates with past remediation	Project restores injured resources and integrates with past remediation but does not address stream restoration	Project restores injured resources and integrates with past remediation but does not address stream restoration, groundwater restoration, or restoration of new waste removal areas

Assessment Criteria	No Action	BNRC Restoration Recommendation. Fund projects based on BNRC working session and public process	Alternative 1. Waste removal alternative with waste/cap area improvements	Alternative 2. Replacement of drinking water supply with waste/cap area improvements
Public Support	Low public support	Alternative developed with public participation	Alternative developed with a limited subset of public participation categories	Alternative developed with a limited subset of public participation categories
Benefits to Butte Area One	No benefit to the injured resource or services provided by the injured resource	Highest benefit to the injured resource and replacement of lost services	Benefits the ground and surface water resource but does not replace lost services	Replaces only drinking water lost service and benefits surface water through reduction in sedimentation
Silver Bow Creek Ecosystem Health	Not protective of Silver Bow Creek ecosystem health	Protective of Silver Bow Creek watershed and ecosystem health	Protective of Silver Bow Creek watershed and ecosystem health	Limited protection of Silver Bow Creek watershed and ecosystem health
Long-Term Effectiveness	Not protective long term	Protective long term for multiple restoration categories	Protective long term for limited restoration categories	Protective long term for limited restoration categories
Matching Funds and Cost Sharing	No matching funds	Incorporates matching funds and cost sharing	Does not incorporate matching funds and cost sharing	Does not incorporate matching funds and cost sharing
Coordination and Integration	No coordination and integration	Coordinates with ongoing and future response actions	Coordinates with ongoing and future response actions	Coordinates with ongoing and future response actions
Normal Government Function	Not applicable	Water system improvement component would augment normal government functions	Does not fund normal government functions	Water system improvement projects augments normal government functions

4.4 Cost – Benefit Determination

A significantly important criterion for NRDP restoration planning is cost-benefit. Because each of the alternatives have about the same costs and when an evaluation of benefits is applied across the range of restoration alternatives considered in this plan, the BNRC Restoration Recommendation delivers the greatest benefit to injured natural resources in Butte Area One and is preferred. The BNRC Restoration Recommendation would benefit Butte Area One by implementing projects that:

- reduce the potential for sedimentation and contaminant transport to surface water by revegetating areas previously reclaimed but where adequate vegetative diversity and abundance is not yet established;
- remove contaminated mining wastes left in place which currently impact groundwater and surface water;
- provide significant funding for improvements to public drinking water supply;
- restore area streams by enhancing riparian vegetation, removing barriers to fish passage, and improving in-stream flows;
- provide recreational opportunity associated with open space and surface water in and near Butte Area One; and
- create a fund for future projects that may complement on-going restoration projects and remedy actions.

5 Conclusions and Recommendations

The NRDP staff conceptualized restoration projects for Butte Area One in their 2007 BAO Draft Conceptual Restoration Plan. In 2010, the BNRC was formed and developed the BAO Process Plan, which was signed by the Governor in the spring of 2012, in order to guide their decision making as they drafted, with NRDP assistance, a restoration plan for Butte Area One. This Process Plan called for providing opportunity for the public to participate in the restoration process. The BNRC executed a thorough campaign to solicit public input, and the citizens of Butte and the surrounding areas responded by submitting 100 completed restoration project idea forms which helped identify the restoration needs and desires for Butte Area One. During the past summer, the BNRC evaluated these public ideas along with those identified by other investigations. After many hours of deliberation, the BNRC developed the "BNRC Restoration Recommendation." The BNRC Restoration Recommendation incorporates the restoration project ideas developed during this process and analyzes the restoration project alternatives generated during the planning and public participation process.

Based on the comparative analysis presented in Section 4 of this plan, the BNRC Restoration Recommendation is the preferred alternative to implement projects which are intended to restore the injured groundwater in Butte Area One, the surface water of Silver Bow

Creek and its tributaries, and restore the services lost because of the injury to those resources. The BNRC Restoration Recommendation is preferred over the other restoration alternatives because it more completely achieves the legal and policy criteria set forth in the 2012 BAO Process Plan. When compared to other action alternatives, the BNRC Restoration Recommendation should produce more benefits to Butte Area One injured resources and replaces more of the services lost because of the injury.

6 Restoration Plan Implementation

The 2007 BAO Draft Conceptual Restoration Plan provides that once the Final BAO Restoration Plan is approved by the Governor, the NRDP, working primarily through its Butte staff member, will be responsible for "overseeing implementation of that plan, including design and construction oversight and ensuring the proper accounting of all expended funds." It is the BNRC's recommendation that all projects and expenditures derived from the BAO restoration fund be managed and operated from the Butte NRDP office to the greatest extent possible. The 2007 BAO Draft Conceptual Restoration Plan originally assumed that Butte-Silver Bow would take the lead in implementing this Final BAO Restoration Plan pursuant to a Memorandum of Understanding (MOU) with the NRDP. Under this approach, the county would be responsible for hiring and procuring needed employees, contractors and consultants for implementation of the plan and associated work. However, the subsequent 2012 BAO Process Plan, at page 12, provided that "other approaches to implementation of the final restoration plan can be considered as part of the development of the final restoration plan." After further consideration and in light of the preferred BNRC Restoration Recommendation, those additional approaches could include State implementation of portions of the alternatives, such as mine waste removal and stream restoration, or private entities implementing other elements of the plan pursuant to a separate MOU with the NRDP or BSB. This would be in addition to BSB taking the lead on the implementation of certain projects, such as the Basin Creek water treatment plant and mine waste area improvements. Implementation of any part of the plan, of course, must be in compliance with all applicable laws and regulations, including procurement, health and safety, labor and prevailing wage laws.

Funding of BSB and other entities for project development, design and implementation work will be on a reimbursement basis. Reimbursement will occur following the submittal of a completed and correct invoice, with proper cost documentation of and a progress report on the activities covered under the invoice, pursuant to provisions of the applicable contractual arraignment with the NRDP.

As provided for in the 2008 Consent Decree, administrative costs incurred by the State related to the implementation of the *Final BAO Restoration Plan* shall continue to be funded by the BAO Restoration Fund. Those costs shall include, without limitation, in appropriate instances: costs of contracting and overseeing design and construction; accounting and auditing costs; cost of preparing annual reports; costs of obtaining independent technical review; costs of assuring that restoration funds are not spent on remedy; and providing for the participation of the BNRC and other public involvement and the State's costs related thereto.

The BNRC Restoration Recommendation establishes seven project categories and proposes to fund six of those categories with specific amounts of money as specified in Table 3, above. The following procedure will be utilized to allocate expenses and interest earnings and to track funds, and will: 1) optimize the amount of interest earned on the overall BAO Restoration Fund, thereby providing the most interest earning to the allocated categories; 2) separate and track the balances in the six funded project categories by using an Organizational Code (ORG) tracking system; and 3) calculate and allocate interest earned to each category. An individual ORG number will be assigned and used to track all expenses for each project category account. The interest earned on the overall BAO Restoration Fund will then be divided proportionately among these accounts based upon their individual balances at the end of each fiscal year-end.

The 2007 BAO Draft Conceptual Restoration Plan also envisioned that the role of the BNRC would cease upon the approval by the Governor of a final BAO Restoration Plan that would allocate the entire \$28 million settlement amount earmarked for the BAO injured resources. However, this Final BAO Restoration Plan, which was approved by the Governor in December 2012, in paragraphs 3.2.6 and 3.2.7, reserves from present allocations, a total of \$2 million for recreation and "small/miscellaneous" projects to be allocated in the future and no later than the end of 2016. Accordingly, during this four year time period, from the beginning of 2013 through 2016, the BNRC may continue to meet as necessary or appropriate for the purpose of fulfilling its responsibilities as provided in paragraphs 3.2.6 and 3.2.7. The BNRC will continue to be staffed by the NRDP, and the BNRC will operate under the same rules and conditions that it has previously operated or chooses to subsequently adopt to the extent that those rules and conditions do not conflict with this BAO Restoration Plan or the other documents that have been approved by the Governor, as they relate to the BNRC. During this four year period, as requested by the BNRC chair, the NRDP shall report at BNRC meetings on the progress of the implementation of the BAO Restoration Plan. At such meetings the BNRC may comment on the implementation of the plan and propose changes in how the plan is being implemented. The NRDP will fully consider such BNRC input and work to resolve differences of opinion with the BNRC. If the BNRC disagrees with the resolution of differences as proposed by the NRDP, the BNRC shall have the option of bringing, in a timely manner, the matter to the Trustee Restoration Council for resolution. In addition, the State will issue annual reports that will describe the status of BAO restoration project implementation.

The Trustee made the final decision on the *BAO Restoration Plan* following consideration of the input of the Trustee Restoration Council, the BNRC, the NRDP and the public. Should it be necessary to make significant, substantial changes in this *Final BAO Restoration Plan*, such changes would be subject to the same review and public comment steps prior to a final decision by the Trustee. Table 3 specifies the restoration fund amounts allocated by this plan to each of seven restoration categories. When the need arises, fund amounts may be transferred from one or more of these restoration categories to another such category without triggering a "significant, substantial change" to this plan for purposes of this paragraph provided that the cumulative amount of transfer(s) to that other category is not greater than 10% of the original allocation to the category.

In the event the implementation of this *Final BAO Restoration Plan*, not including monitoring and operation and maintenance, is not concluded by the end of 2016, the BNRC may

petition the Governor, through the Trustee Restoration Council, with input from the public and NRDP, to extend its term.

Finally, it is understood that beginning in 2013 there will or may be changes in state and local elected officials, and it is possible that they may appoint new members to the BNRC. In such event, and like the original appointments to the BNRC, the Butte Silver Bow Chief Executive may appoint six qualified Butte citizens or local officials to the BNRC, subject to the approval of the Butte Silver Bow County Commissioners, and the Governor may appoint three qualified citizens or government officials to the BNRC, who would reflect more state-wide, rather than local, interests.

Attachment 1: Definitions

The short definitions that follow are intended to help applicants identify the types of projects that will restore, rehabilitate, replace, and/or acquire the equivalent of injured natural resources and/or lost services.

Natural Resources: "Natural resources" that may be addressed through UCFRB Restoration Fund projects include the land, fish, wildlife, biota, air, surface water, groundwater, and other resources that: 1) are owned, held in trust, managed or controlled by the State of Montana; 2) have been injured from exposure to and/or contact with hazardous substances generated by mining and mineral processing in the UCFRB conducted by ARCO and its predecessor, the Anaconda Company; and 3) were the subject of the Montana v. ARCO lawsuit. A description of the injured natural resources at the BAO site is provided the 2007 *DCRP*. ¹²

Services: "Services" are the physical and biological functions, including the human use of those functions, performed by the natural resource, or that would have been performed by the natural resource had it not been injured by the release of hazardous substances. A service provided by an injured natural resource, or that would have been provided absent the injury to the natural resource, may also be addressed through UCFRB Restoration Fund projects. Services include ecological services such as flood control and erosion control, habitat, and food chains, as well as human services such as recreation and drinking water consumption.

Injury: "Injury" to a natural resource is the measurable adverse change in the chemical, physical, or biological quality or the viability of a natural resource resulting from exposure to a release of a hazardous substance.

Baseline: "Baseline" refers to the condition of a natural resource and the services it provided that would have existed had the discharge of the hazardous substance not occurred.

No Action-Natural Recovery Period: "No Action-Natural Recovery Period" refers to the time needed for recovery of an injured resource to baseline conditions if no restoration efforts are undertaken beyond response actions. This time period depends on many factors, including the extent of the injury, the persistence in the environment of the hazardous substance to which the natural resource is exposed, and the extent of response actions or other human intervention.

Remedial Actions/Remediation: "Remedial actions," also referred to as response actions, are those measures undertaken by the EPA or the State of Montana at contaminated sites that are deemed necessary to protect public health or the environment and comply with environmental standards. Although response actions are not designed to restore injured natural resources or services, they may have this effect to some extent. They may reduce or eliminate the length of time for natural recovery of an injured natural resource. Generally and collectively, remedial, removal, or response actions are also commonly referred to as "remediation."

¹²Butte Ground and Surface Water Restoration Planning Process and Draft Conceptual Restoration Plan (DCRP), prepared by the NRDP, Nov. 2007, pp. 2-6.

Restoration: The term "restoration" is used in both a general sense and specific sense in this document. Used in a general sense, "restoration" generally refers to the four types of actions authorized under federal law to address injuries to natural resources (i.e., restoration, rehabilitation, replacement, and acquisition of the equivalent natural resources). Used in the specific sense, "restoration" refers to actions that operate directly on the injured resources and services to return them to baseline conditions or to accelerate the recovery process. For example, in a situation where numerous sources are contaminating groundwater, removing the most significant sources would lessen the injury and result in the groundwater's recovery, or "restoration," to baseline sooner than would otherwise occur.

Rehabilitation: Actions constituting "rehabilitation" attempt to return the injured resources and services to a state different than their baseline condition, but still beneficial to the environment and the public. For example, where injury to a conifer forest resulted in a loss of upland big game habitat, planting grasses and shrubs would create upland bird habitat while only beginning the process of restoring upland big game habitat.

Replacement: Actions constituting "replacement" seek to create or enhance resources and services equivalent or very similar to those that have been injured, but away from the immediate site of the injury. For example, where an injury to a trout fishery has occurred, improvements to a nearby stream would enhance its trout fishery and would, in effect, constitute "replacement" of the injured fishery.

Acquisition of Equivalent Resources: Actions constituting "acquisition of equivalent resources" involve acquiring unimpaired resources comparable to those that are injured. Acquisition of equivalent resources can hasten recovery or protect the injured natural resources. For example, acquiring healthy land adjacent to injured land can relieve pressure on the injured land and hasten its recovery. Or acquisition of equivalent resources may compensate the public for its diminished ability to use the injured resources. For example, although acquiring unimpaired land for public use does not restore the land that has been injured, it does make other land available for public use.

Attachment 2: BNRC Membership

The Butte Natural Resource Damage Restoration Council consists of:

Elizabeth Erickson, Chairperson, appointed by B-SB Chief Executive Paul Babb

Mark Gollinger, appointed by B-SB Chief Executive Paul Babb

Ruth Lee, appointed by B-SB Chief Executive Paul Babb

John McKee, appointed by B-SB Chief Executive Paul Babb

Chad Okrusch, appointed by B-SB Chief Executive Paul Babb

Emmett Riordan, appointed by B-SB Chief Executive Paul Babb

Larry Curran, appointed by Governor Schweitzer

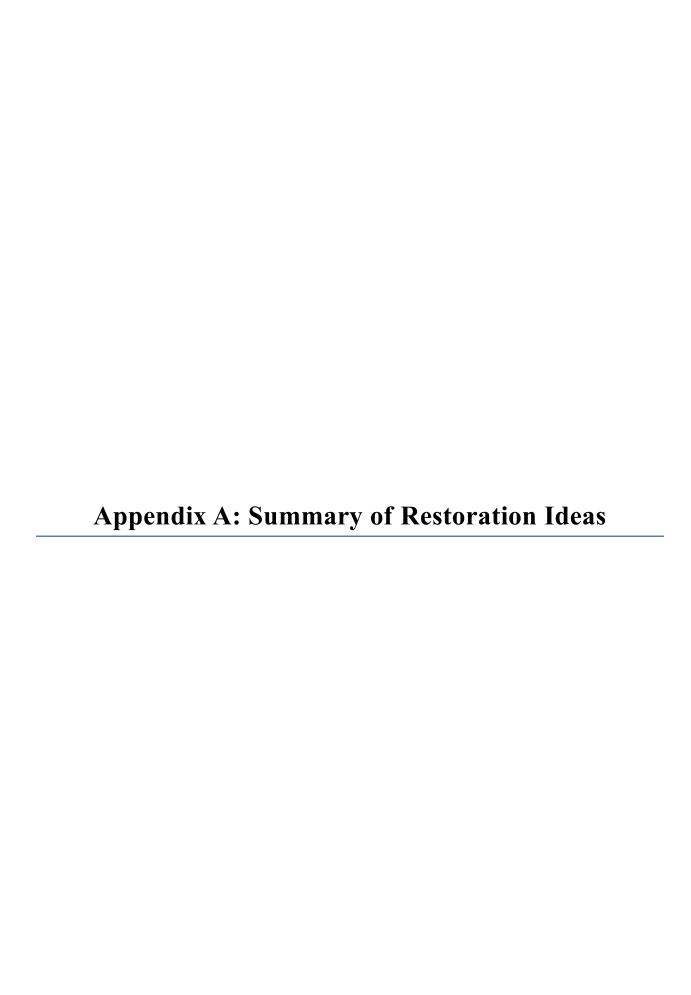
Steve Gallus, appointed by Governor Schweitzer

Helen O'Connor Joyce, appointed by Governor Schweitzer

Attachment 3: BNRC Meeting Summaries

Date	Major Topics Covered
4-8-10	Orientation Session on NRD Basics and Summary of Injuries to Butte Area One
5-10-10	Summary Presentations on BPSOU ROD and Remedy Status
6-10-10	Summary Presentations on Butte Mine Waste Covers and BRES Evaluation System
7-12-10	Tour of Butte Hill Mine Waste Cover Sites
7-15-10	BAO Sites Updates: Aquifer Test, Mine Caps and BNRC Meeting Procedures
8-5-10	Summary Presentation on BSB/ARCO Allocation Agreement
8-26-10	Tour of Butte Area One
9-30-10	Presentation on MBMG Aquifer Test
11-8-10	Briefing on UCFRB Advisory Council's Long Range Guidance Plan
12-9-10	Working Session on draft BAO Process Plan and Presentation on MBMG Blacktail Creek Groundwater/Surface Water Characterization Study
1-13-11	Working session on draft BAO Process Plan
2-10-11	Working session on draft BAO Process Plan
3-10-11	Presentation from MSU-FWP and CFWEP on Silver Bow Creek Fisheries
4-14-11	BNRC Action on draft BAO Process Plan
6-16-11	Field Trip to MT Tech's Native Plant Diversity Grant Project Sites
8-11-11	Presentation on DEQ's Use Attainability Analysis for Silver Bow Creek and the Clark Fork Coalition's Aquatic Restoration Strategy for the Upper Clark Fork Basin
9-8-11	Presentation from MBMG on Updated Parrot Tailings Cost Removal Estimate
10-6-11	Presentation from EPA on Parrot Tailings Remedial Decisions
11-3-11	Consideration of Column Study and Proposed Final BAO Process Plan
11-15-11	Working Session on Proposed Final BAO Process Plan
12-8-11	Presentation from BSB on Restoration Project Ideas and Priorities
1-12-12	Final Review and Approval of Proposed Final BAO Process Plan
1-18-12	Tour of Horseshoe Bend Water Treatment Plant with Montana Resources
2-7-12	Butte Water Preferred Option: Piping Silver Lake water to Feeley WTP and BSB Tree Planting Project Proposal

Date	Major Topics Covered
3-8-12	Brainstorming Session for Public Idea Campaign
3-14-12	Restoration Idea Public Workshop I at Quality Inn
3-20-12	Restoration Idea Public Workshop II at Butte Archives
4-17-12	Presentation from Montana Tech Metallurgical Engineering Design Team on the "Feasibility of Copper Extraction from the Parrot Tailings Site"
5-8-12	Expedited Action Request for BSB Tree Planting Project and Update from Butte Water on Silver Lake as a Replacement for Basin Creek
5-22-12	Review of BAO Restoration Ideas Submitted by Public
6-12-12	Funding Decision on BSB Tree Planting Project – Expedited Request and Montana Dept. of Environmental Quality Presentation on "Drinking Water Quality Regulations, Total Organic Carbon and Disinfection By-products"
6-26-12	Request by BSB Chief Executive for a Basin Creek Water Treatment Plant and Working Session on Restoration Category Determination and Straw Poll Exercise
7-10-12	MBMG Task Order 5 Amendment and Working Session on Waste Cap Improvements and Revegetation
7-24-12	Field Trip to Blacktail Creek in Butte Area One
7-26-12	Presentation by MBMG on the "Hydrologic Investigation of Groundwater Impacted by Wastes Left in Place in the BPSOU" and Working Session on Mine Waste Removal and Stream Restoration
8-2-12	Field Trip to Public Idea #50 Aspen Grove on Parrot Mine Dump and BSB Tree Planting Locations Near Granite Mountain Memorial
8-9-12	Working Session on Water System Improvements, Storm Water Controls, Recreation and Small Projects
8-23-12	Review of Consultant's Evaluation of Butte Water's Groundwater Restoration Plan from UCFRB Settlement and BSB Request for Basin Creek Water Treatment Plant and Working Session on BNRC Allocation of Funds to Restoration Categories
8-30-12	Working Session on Butte Area One Preferred Restoration Alternative
9-27-12	Review pre-Draft Butte Area One Restoration Plan
10-4-12	Review Revised pre-Draft Butte Area One Restoration Plan
10-10-12	Review Revised pre-Draft Butte Area One Restoration Plan
11-8-12	Public Hearing on Draft BAO Restoration Plan
11-27-12	Review Draft Response to Comment Document



Restoration of the Upper Silver Bow Creek Corridor Butte Area One Restoration Project Ideas

Idea#	Submitted by	Project Idea	Location	Total Requested Funding (\$)	Total Recommended Funding (\$)	Cost Notes
1	Trinity Berry, 11 yrs old	This idea would remediate and restore Silver Bow Creek from the bottom of the MRI property to where the creek is already remediated by removing remaining mine wastes in the Creek and on adjacent land. Removal of mine waste would be a step towards restoring Silver Bow Creek to a fully functioning fishery.	LAO along SB Creek from the bottom of the mine to where the creek is already remediated.	5,000,000		No cost detail.
11	, -	Remove remaining mine wastes from Silver Bow Creek within the LAO. The letter of support also references Parrot and Diggings East Tailings, the need for removal of those wastes and restoration of the areas.	Parrott Tailings, Diggings East, North Side.	0	0	No funding detail.
12	301 N. Crystal	Remove the Parrot, Northside, and Diggings East Tailings, restore Silver Bow and Blacktail Creeks, and construct a park/trail/interpretation center in LAO west of Montana Street. The proponent advocates negotiating more remedy monies from ARCO for the tailings removal.	Parrot Tailings + other + LAO west of Montana St.	5,000,000	0	No cost detail.
16	lim keane	Remove the Parrot Tailings with a funding source outside of the NRDP BAO monies and then use the NRDP monies to restore the area.	Parrot Tailings	0	0	No funding detail.
17	Bobbi Stauffer robertastauffer@hotmail.com	At least partial removal of the Parrot Tailings and disposal of the tailings on MRI property.	Butte City-County Shops	0	0	No funding detail.
18	Noor Parwana 782-3682	Improve Silver Bow Creek habitat and the fishery through removal of all remaining tailings in the corridor. The proponent also advocates alternative sources of funding (not NRDP BAO funding) for the removal effort.	Parrott Tailings	5,000,000	0	No cost detail.
22	11231 W. Quartz St.	Collaborate with ARCO (for funding) and removal of the Parrott Tailings to help restore Silver Bow Creek.	Parrott Tailings, Diggings East, North Side	5,000,000	0	No cost detail.
25	Dr. John Ray 915 W. Galena bodinman2003@yahoo.com	Remove the Parrot Tailings.	Parrott Tailings	0	0	No funding detail.
29	Mike Flanick PO Box 37 Ramsay, MT 59748 533-9530	Remove mine waste contaminated material throughout the BAO. The purpose of the removal would be to protect water quality and improve local fisheries.	Butte Area One	0	0	No funding detail.
41	Butte Restoration Alliance	Remove the Parrot Tailings using alternative sources of funding (not NRDP BAO funding) for the removal effort.	Parrott Tailings	5,000,000	0	No cost detail.
49	Robert E. Olson George Grant Chapter of TU 617 N. Henry Butte, MT 59701 560-3791	Clean up BAO mine wastes as a groundwater protection measure.	This area is wetland area just south of I-90/15 between Kaw and Oregon Ave.	1,000,000	0	No cost detail.
53	Hoffman Families 490-0772 dhoffman@cccscorp.com	Remove the Diggings East, Northside Tailings, and other area mine waste contamination to protect area residents who use these areas for cycling, biking, and walking. The project proponent's note that nearby creeks would also be protected from contaminated sediment runoff during storm events.	The land north of George Street, south of Casey Street and east of Kaw Ave.	0	0	No funding detail.
54	Butte 490-5758	Remove the Diggings East, Northside Tailings, and other area mine waste contamination to protect area residents who use these areas for cycling, biking, and walking. The project proponent's note that nearby creeks would also be protected from contaminated sediment runoff during storm events.	The land north of George Street, south of Casey Street and east of Kaw Ave.	0	0	No funding detail.

ldea#	Submitted by	Project Idea	II ocation	Total Requested Funding (\$)	Total Recommended Funding (\$)	Cost Notes
60	518 W. Granite Butte	Stop organic contaminants from entering Silver Bow Creek near Montana and Front Streets by excavating and removing petroleum contaminated subsurface soils south of the Holland Rink. The organic contamination noted in this idea is from a historic Standard Oil facility and may be the subject of further investigation by the MDEQ underground storage tank section.	Area below the old Holland Rink (south of current Safeway Store).	5,000,000	0	No cost detail.
63	Skyline Sportsmen Assoc.	Remove mine wastes in the pond areas near the Butte Chamber of Commerce building and on both sides of Interstate 90. This idea may be coordinated with the stream restoration alternative idea of developing the shallow pond near the Butte Chamber of Commerce and Blacktail Creek into a fishing pond.	Butt Chamber of Commerce and I-90.	0	0	No funding detail.
71	Marty Daily 498-5617 martin.daily@northwestern.com	Remove slag and mine waste dumps along Moulton Road at the head of the drainage that drains into Browns Gulch. This site is located in the Westside Soils Operable Unit.	Moulton Road	100,000	0	No cost detail.
87-99	Donna Bowman; Bernadette Leuis; Nick Leuis; Michaellynn Hawk Director Indian Peoples Action; Angela Longfox; Patty Boggs; Scott Musgrove; James Dolan; Danelle Stein; Debra Dick; Alta Boggs Longfox; Hugh Craig; Ann Hemingway		LAO along Silver Bow Creek from the bottom of the mine to where the creek is already remediated.	5,000,000	0	No cost detail.
	IBNRC Recommendation	Corridor restoration to augment tailings removal with other entities and possibly other funding sources.			10,000,000	

Total

36,100,000

10,000,000

Waste Area Improvements/Revegetation Butte Area One Restoration Project Ideas

Idea #	Submitted by	Project Idea	Location	Total Requested Funding (\$)	Total Recommended Funding (\$)	Cost Notes
	NRDP	NRDP in the Conceptual Draft Restoration Plan (NRDP 2007) proposes placement of up to 12 inches of growth medium (topsoil, fertilizer, compost, mulch and/or other soil amendments) on previously unreclaimed or poorly reclaimed waste sites that are protected from future development (areas designated as open space). This involves placement of growth medium and a diverse seed mix on approximately 100 acres. The 2007 Plan identifies several discrete areas within the BAO that comprise the 100 acres and provides detailed cost estimates for performing the work. The idea may overlap significantly with other ideas discussed in this Plan which specify or would be enhanced by placing new growth medium at various depths or by amending existing growth medium, and by seeding.		2,714,000	Costs include \$1.24M for mobe/demobe, engineering, and contingency and \$2.76M for soil cover, amendments, fertilizer, and seeding up to 100 acres.	
	BSB	The BSB proposal involves testing soil properties and adding soil to depths up to 24 inches in areas of inadequate growth medium thickness for forbs and shrubs. Up to 48 inches of soil would be placed in areas of inadequate growth medium thickness for trees. Compost and other soil amendments would be used where needed to enhance soil properties for plant growth. Mature trees would be planted and a diverse seed mix would be applied to complete revegetation in areas protected from future development. The idea may overlap significantly with other ideas discussed in this Plan which specify or would be enhanced by placing new growth medium or by amending existing growth medium at various soil depths, and by tree/shrub planting.	Multiple locations in BAO.	4,530,000	2,080,000	Year 1 costs, 10 years requested up to \$4.53M. Of the \$453K annual cost: \$36K is labor and benefits; \$300K is contracted services including trees; \$58K is soil and soil amendments; and, \$59K is contingency.
	Amy Lockmer Westside HOA PO Box 302 Butte, MT 59703 491-1725	The Westside HOA has a community park area that is an old mine, the Britannia. Nothing can be built on the old mine or the surrounding area because of the mine shaft and cap. The soil does not exceed EPA limits but does not grow any vegetation (even weeds).	Britannia Blvd in Westside subdivision.	24,000	0	1,714 CY of soil cover @ \$14/CY installed.
14	John Chebul 494-4490	Cap all open waste areas. Plant trees and shrubs in reclaimed areas + also in parks + fields in Butte Area One.	Anywhere in the priority areas.	0	0	No funding detail.
15	Sharon Chebul 494-4490	Reforest with trees and shrubs in undeveloped areas. Also, in city/county parks. Soils to the capped or enhanced before planting.	Anywhere in the Butte Priority Soils boundary and beyond.	0	0	No funding detail.
23	Joe Griffin 560-6060	Re-establish native vegetation in Upper Missoula Gulch with an emphasis on trees and shrubs. Willows in the Gulch bottom, aspens in the side gulches, mtn mahogany on dry slopes, etc. Also re-establish grassy areas with local native grasses and forbs, which would reproduce grassland ecosystems found on south side of Timber Butte. This should be considered a 5 or 10 year program that would be coordinated with BRES.	Existing open space in Missoula Gulch from Lexington Mine to Caledonia Street.	0	0	No funding detail.
	Butte Urban Forestry Board Janel Madrazo, Chairperson George Everett, Sharon Chebul, Mark Syverson, Charlie O'Leary, Phil Cammack, Chris Douglass 723-0217	An area where damage is evident is McGruff Park located just west of Shields Ave. near the headquarters of Montana Resources, and immediately adjacent to the Butte Area One boundary. McGruff Park is 2.3 acres and has only 15 on it and a couple of shrubs. Runoff from the park flows southwesterly directly towards the site of the Parrot tailings. Increased vegetation in the park may reduce the storm water runoff and the groundwater flows toward the tailings. The park could use 30-50 more trees and some perimeter shrubs and hedges. Currently there are no trees in the area of the skateboard park. This board also wrote a letter of support dated April 4th for the B-SB "Butte Tree Planting Project: Species Diversification on the Hill."	McGruff Park.	16,000	0	Materials and labor for planting 30 to 50 trees and some additional shrubs.
	Norman DeNeal 2001 Porter Avenue Butte, Montana 59701-6243 723-6656 normandeneal@hotmail.com	to illustrate what a mine cover could naturally look like 50 - 100 years from now. (Four page proposal with detailed map and budget). This restoration project idea proposes planting native	The 6.26 acre Parrot (Mine) south slope mine cover next to the present Helsinki Bar. The cover is east of Arizona Street to east of Covert Street and north of Granite Street and north of Broadway.	206,000	206,000	Proposed as a 12 year project with the majority or the work in year 1 and 2. Of the \$206K budget: \$14k is for a water delivery system; \$21k is for trees, plants, and materials; \$4k is for a chipper; \$45k is for watering; and, \$122k is for labor.
56	Kristen Snyder Douglass MT Tech	Continue funding of the project "Restoring Native plant diversity in the Upper Clark Fork Basin; a demonstration project using novel techniques to produce sustainable and weed resistant natural plant communities." This project will help stabilize the caps reducing the movement of sediment and mine waste contamination into surface water. Goals: Dispersal Islands with and without forb sods—to establish sources for native plant diversity, 14 sites prepared during past three years, forb sod production, seed collection, breaking dormancy of collected seeds, forb orchard and shrub nursery, increased facility temporary greenhouses built to overwinter 1250 forbs and 1200 shrubs. Future Plan: forb sods—continue to produce forb sods, 30 one meter square sods twice per year. Also produce outside forb sods and direct seeding—will decide which is most successful. Seed Collection—will continue to look for new populations adapted to our climate. Forb Orchard, Shrub Nursery—BSB is cooperating to expand orchard and start a nursery so we can provide plants that several years old. Match I will continue to direct the project with my time as matching value, MT Tech will continue providing the green house, lab building and space for sods and orchard and continue to provide O&M for greenhouse, and provide a truck. Budget requirements: Full-time project coordinator to maintain greenhouse seed collecting/treatment, build sods and maintain orchard and nursery. Soil, commercial seed, watering devices, misc. hand tools.	On "caps" and disturbed areas as coordinated by BSB.	2,500,000	1,000,000	Year 1 costs = \$250K, 10 years funding requested to \$2.5M.
59	Mary Kay Craig 518 W. Granite Butte 723-3851 marykaycraig@bresnan.net	Restore a clean and healthful environment (non-toxic ambient AQ) on the Butte Hill by preventing mobilization of "contaminants of concern" and crystalline silica glass from Historic Mining landscape east of Granite Mountain Memorial. Minimize damage to lungs in windy events by soil caps where contours allow. Also cap waste dumps west of Missoula Gulch that appear to be overlooked by EPA's remedy. EPA/ARCO do caps. NRD plant to minimize erosion.	East of Granite Mountain Memorial. Portions of Missoula Gulch.	0	0	No funding detail.
64	Skyline Sportsmen Assoc.	Plant native grasses, plants and trees in the park area and around the proposed Public Fish Pond to be built behind the Hillcrest School.	Hillcrest School.	0	0	No funding detail.
72	Dr. Ragan Callaway ray.callaway@mso.umt.edu 406-243-5077 and Giles Thelen giles@mso.umt.edu 406-243-5935	Promoting Native Plant Diversity in the BPSOU. Our group has been working to promote native plant diversity in the BPSOU through a combination of strategic seeding, use of weed-resistant native species, and diverse mixes of appropriate native species. We are proposing to expand the area to which we apply our successful revegetation approaches and coordinate the expansion with new techniques developed at the U of M. Goals: restore areas to pre-mining condition, protect water/wildlife resources, resist invasion of unwanted species, use Biochar and solarization for max results.	Concentrate efforts in the BPSOU.	1,900,000	0	Year 1 costs, 10 years funding requested to \$1.9M. Of the \$190k annual funding, salary and benefits = 70%; supplies = 20%; and, travel and communications = 15%.
81	James Cornish james.cornish@mse-ta.com Kriss Douglass	MSE-TA and the native Plant Diversity Group from Montana Tech will collaborate in the development of and potential commercialization of soil-free grass/forb/shrub mats for establishing metals/acid-tolerant native plant communities in the Uplands of the Clark Fork River Basin. Project does not meet legal threshold.	BPSOU/Area One. east of Main St and north of Park St.	100,000	0	No detailed labor/materials breakdown.

Total 13,276,000 6,000,000

Stream Restoration Butte Area One Restoration Project Ideas

Idea #	Submitted by	Project Idea	Location	Total Requested Funding (\$)	Total Recommended Funding (\$)	Cost Notes
1	Trinity Berry, 11 yrs old 1317 Casey Street 533-8293	Remediate and restore Silver Bow Creek in LAO from the bottom of the MRI property to where the creek is already remediated. The purpose would be to fully restore the fishery.	LAO along SB Creek from the bottom of MRI to where the creek is already remediated.	5,000,000	0	No cost detail.
13	Carl Hafer 6050 Porter 494-2717	Use Basin Creek Reservoir water to increase flows in Silver Bow Creek for the purpose of improving the fishery.	Basin Creek Reservoir to Silver Bow Creek.	5,000,000	0	No cost detail.
30	Mike Flanick PO Box 37 Ramsay, MT 59748 533-9530	Construct a storm water retention pond in the Silver Bow Creek stream channel just before its confluence with Blacktail Creek.	Center of BAO, located in the Silver Bow Creek Stream Channel just before its confluence with Blacktail Creek.	0	0	No funding detail.
36	Mike Flanick PO Box 37 Ramsay, MT 59748 533-9530	Replace culverts where the Pony Express Trail crosses Browns Gulch Creek with a bridge. The stream bed in the area of culvert removal would be restored. Bridges would provide for restoration of a natural stream bed for fish habitat and migration. The objective of culvert removal would be to improve the fishery and improve recruitment of fish from tributaries of Silver Bow Creek. A parking area would be constructed to allow public access to Browns Gulch Creek.	Browns Gulch Creek just above its confluence with Silver Bow Creek.	0	0	No funding detail.
42	Butte Restoration Alliance	Implement recommendations from the 2005 Silver Bow Creek Watershed Restoration Plan and the 2009 Current Status of Blacktail Creek, Recommendations for Habitat Improvement, and Suggested Implementation Plan .	Blacktail Creek from Nine Mile (junction of MT Hwy 2 and Continental Drive) to Silver Bow Creek	500,000	0	No cost detail.
47	Robert E. Olson 617 N. Henry Butte, MT 59701 560-3791	Restore the Blacktail and Bell Creek area by Father Sheehan Park to a pre-disturbance condition	Father Sheehan Park	500,000	0	No cost detail.
52	Steve McGrath Interim Greely Neighborhood Community Coalition 2601 Grand Ave Butte, MT 59701 406-422-3253 smcgrath@mtech.edu	Restore a portion of Horse Canyon Creek adjacent to Farrell Street. This reach is approximately 1.5 miles. Historically this creek was a naturally drained tributary to Silver Bow Creek. The project would test for and remove contaminated soil, replace contaminated soil with suitable growth media, and establish native vegetation. Landscaping would be performed to protect the structural integrity of Farrell Street. A "view point" park would also be constructed on the east remnant of Farrell Street (the section of the street that historically leads to Columbia Gardens.)	Horse Canyon Creek adjacent to Farrell Street, on the eastern side beginning at Texas Street and continuing on to Continental Drive to Grand Ave. West and East of the BNSF railroad track, east of Continental Drive. This distance is approximately 1.5 miles.	500,000	0	No cost detail.
58	Mary Kay Craig 518 W. Granite Butte 723-3851 marykaycraig@bresnan.net	Restore Silver Bow Creek to a natural fishery which supports salmonids, benthic organisms, and aquatic insects. Water quality would be improved by diverting water from the top reach of Silver Bow Creek above Moulton Reservoir to the lower reach at Texas Avenue or by discharging Silver Lake water to Silver Bow Creek at Texas Ave.	LAO, Texas Ave to Blacktail	5,000,000	0	No cost detail.

Idea #	Submitted by	Project Idea	Location	Total Requested	Total Recommended Funding (\$)	Cost Notes
61	Pat Shea Bert Mooney Airport Butte, MT 494-3771 patshea@butteairport.com	Restore Basin Creek along its reach through the airport authority property at Bert Mooney Airport. The project would eliminate areas where Basin Creek flood water and precipitation ponds on airport property.	Basin Creek from south of Shoe String Any to K-Mart.	0	0	No funding detail.
73	Tom Malloy B-SB County	Study the maximum feasible beneficial public use for surface and near-surface water bodies in and around Butte. The study would involve evaluation of multiple water bodies in BSB through a study of soil toxicity, ground and surface water toxicity, property ownership, zoning and growth policy status, and potential site improvements. Maximum beneficial uses for each water body may include stream restoration, revegetation, mine waste removal, recreation, water systems improvements, and storm water controls.	Multiple locations in Butte- Silver Bow County.	\$285K	300,000	Detailed budget.
100	Restore approximately 1,300 feet of Basin Creek through the Butte Country Club. The project proponent believes the project is necessary to protect water quality in Basin Creek (and the downstream waterways), the fishery, and to protect the property of the BCC. During periods of high water, Basin Creek tends to flood Hole #8 at the club. Also, rising groundwater tends to pool in the low areas of the course. The BCC proposes to install a drainage system on this hole and to extend another drain systems recently installed.		North end of Basin Creek.	450,000	0	Butte Country Club proposes 33% cost sharing.
		Silver Bow Creek Restoration Plan Idea #2. Yankee Doodle Creek protection.	Above Yankee doodle tailings	0	0	No funding detail.
		Silver Bow Creek Restoration Plan Idea #4. Basin Creek Westslope Cutthroat Trout habitat.	Above Basin Creek Reservoir	0	0	No funding detail.
		Silver Bow Creek Restoration Plan Idea #16. Blacktail Creek Westslope Cutthroat Trout habitat.	Upper Blacktail Creek	0	0	No funding detail.
	BNRC Recommendation	Upper Silver Bow Creek and tributaries restoration and riparian habitat improvements.	Riparian corridors	0	3,700,000	To be determined during restoration

Total 16,950,000

4,000,000

Municipal Water System Improvements Butte Area One Restoration Project Ideas

Idea #	Submitted by	Project Idea	Location	IFunding (S)	Total Recommended Funding (\$)	Cost Notes
8	Emmett Riordan	Inithlic use including recreation, tishing, and camping etc	Ramsay area - ASiMI pipeline from Silver connect to Fleecer - Big Hole line.	5,000,000	0	No cost detail.
9	Don Peoples Jr. Butte Central Education Foundation East Mercury Street	This idea involves removal of landscaped grasses around the Maroon Activity Center and replacement of the grasses with "desert scaping" that did not require irrigating. Desert scaping would involve installation of weed barrier, decorative rock and gravel, and arid climate trees and shrubs.	East Mercury Street.	0	0	No funding detail.
31	Mike Flanick PO Box 37 Ramsay, MT 59748 533-9530	This idea is to build a treatment facility for the groundwater in BAO. The treated groundwater would be used to increase flows in Silver Bow Creek and to irrigate parks or sports fields. Using groundwater to irrigate parks and sports fields would reduce demand on the Butte municipal water supply system.	Butte Area One.	0	0	No funding detail.
34	Mike Flanick PO Box 37 Ramsay, MT 59748 533-9530	This idea is similar to idea #1 in that it involves drilling wells and using groundwater to irrigate park lands, sports complexes, and other open space currently irrigated by Butte City through the municipal water system.	All over town.	0	0	No funding detail.
51	Jim Rickard and John Riordan Business Agent Int. Union of Operating Engineers local 400 58 W. Quartz Butte, MT 59701 723-7921 iuoe400butte@mt.net	Upgrade restroom units, plumbing, and sewage treatment at the World Museum of Mining. Pave the parking area and install curb and gutter to direct stormwater to retention pond. Project does not meet legal threshold.	World Museum of Mining		0	
	Butte Silver Bow	BSB is proposing to install new systems to treat Basin Creek Reservoir Water. Additional water delivery capacity is needed for Butte to meet peak spring and summer demand and future growth.	Basin Creek Reservoir.	10,000,000	10,000,000	Detailed cost estimates in 2012 Water Master Plan.

15,000,000

10,000,000

Storm Water Butte Area One Restoration Project Ideas

ldea #	Submitted by	Project Idea	Location	Total Requested Funding (\$)	Total Recommended Funding (\$)	Cost Notes
20	Noorjahan Parwana 782-3682 nparwana@hotmail.com	This idea involves using natural means of stormwater control to control flows from Butte Hill towards Silver Bow Creek. These means of stormwater control would include topographical analysis and manipulation, and planting vegetation that would slow runoff.	Uptown Butte with drainage toward SB Creek - in addition to curbs, etc.	0	0	No funding detail.
30	Mike Flanick PO Box 37 Ramsay, MT 59748 533-9530	This idea involves constructing a stormwater basin just before the confluence of Blacktail Creek and Silver Bow Creek, and maintaining the pond as a fishing resource.	Center of Butte Area One, located in the Silver Bow Creek Stream Channel just before the confluence with Blacktail Creek.	0	0	No funding detail.
32	Mike Flanick PO Box 37 Ramsay, MT 59748 533-9530	discharge to Silver Bow Creek. The objective of the system would be to capture contaminated sediments before they enter the Creek.	The town of Rocker.	0	0	No funding detail.
43	Bob McDonough 406-491-1805		McDonough Property 1015 S. Montana Street.	0	0	No funding detail.
	Brendan McDonough 1911 Argyle Street Butte, MT 59701 bmcdonough@bresnan.net	Public idea #44 is to address issues with storm water run-off from Butte Hill discharging onto private property owners including the private lot south and west of KXLF TV and Summit Beverage.	McDonough Property 1015 S. Montana Street and others.	0	0	No funding detail.
55	Deanna Queer Interim Greely Neighborhood Community Coalition 2601 Grand Ave Butte, MT 59701 406-490-5758 dhoffman@cccscorp.com	Ithroughout most at the neighborhood. There are random sections at surh but not enough to	East of Texas Ave., west of Continental, south of Farrell St., north of grand Ave.	0	0	No funding detail.
62	Keith Ingram 1115 Missouri Butte, MT 59701 723-5262	This project is a request to mitigate a stormwater issues located on a private lot located on South Alabama Street.	Property located at 800 S. Alabama, Butte, MT.	100,000	0	No cost detail.
66	Les Castern	Plant native grasses, shrubs, and trees around the stormwater ditch and pond at the south end of Utah Avenue (near the walking trail). Also, plantings would be performed at other storm water outlets discharging water into Blacktail Creek.	South Utah Ave.	0	0	No funding detail.
69	Don Davis Northwest Little League 555 Edison Butte 723-5350 ddavis 6@bresnan.net	This idea is to modify the stormwater drainage area at the baseball field on Caledonia Street through culvert installation and vegetation planting so that stormwater does not erode and wash onto the field.	Jim Scown Field on Caledonia St.	100,000	0	No cost detail.
		General pool concept.			0	

Total

200,000

0

Recreation Butte Area One Restoration Project Ideas

Solumited by Project Idea 2 Googre Farrett 3 Director of Systims Sportume 3 Director of Systims Sportume 3 Director of Systims Sportume 4 Director of Systims Sportume 5 Director of Sys	Recommended Funding (\$) 0 0 0 0 0 0 0 0 0 0 0 0 0	Costs are for sampling, surveying, and preliminary design. Waste removal and disposal may be up to \$1M.
2 September of the common section of September of Septemb		preliminary design. Waste removal and
Porctor of Salvine Sportunes Addo S. June Porctor of Salvine Sportunes Addo S. June Both A. Salvine Salvin		preliminary design. Waste removal and
neck Whelen 127 Remark 148 42-342, and 158 Semmens 1518 Variotibal 1518 Variot		
Designers Manager Butter-Short Dist. #1 Butter-Short Dist. #1 111.14. Moretana 21 Im Constraintin 40 37-292. 22 Im Constraintin 40 37-292. 23 Converse Board Guider 24 Converse Board Guider 25 27 10 Ambrest Ave. 26 27 10 Ambrest Ave. 27 28 27 10 Ambrest Ave. 28 27 10 Ambrest Ave. 29 27 10 Ambrest Ave. 20 27 10 Ambrest Ave. 20 28 28 10 Ambrest Ave. 20 29 29 29 29 29 29 29 29 29 29 29 29 29		
21 ABO-73021 Granter Springer Columbia Government on North Excelsion into a winter ice park and a summer water park, orgonized one more legal privacy of project does not meet legal threshold. 25 AL Lubberck 27 3100 Harmon Ave. 484-2720 description of the Columbia Springer Columbia Government of State Street, one half missed water of State Street, one half missed state of State Street, one half missed state of State Street and up to Copper (Green?) Way, Project does not meet legal threshold. More Flanck President and State Street and up to Copper (Green?) Way, Project does not meet legal threshold. More Flanck President and State Street and up to Copper (Green?) Way, Project does not meet legal threshold. More Flanck President and State Street and up to Copper (Green?) Way, Project does not meet legal threshold. More Flanck President and State Street and Up to Copper (Green?) Way, Project does not meet legal threshold. More Flanck President And State Street and Up to Copper (Green?) Way, Project does not meet legal threshold. More Flanck President And State Street and Up to Copper (Green?) Way, Project does not meet legal threshold. More Flanck President And Stat		
24 Carousel Board 3001 Harriston Ave. 43 Luebeck 25 2710 Anherst Ave. 454-222 26 Purchase the 42 acre tract of land on the East Ridge that was the former site of a proposed tramway to the Lady Of the Rockies Statue. The area would be used for hiking and biking. Project does not meet legal threshold. 27 32 N. Alabama 350-4427 28 Restore approximately 230 acres of BSB County owned property bordered by Little Basin Creek Road, Seef Trail Road, and Humbug Drive. This area would be enhanced to provide the Humbug Drive. This area would be enhanced to provide the Humbug Drive. This area would be enhanced to provide the Humbug Drive. This area would be enhanced to provide returning a parting for on the west profition of the property: 28 Substitute Street 494-2559 28 Restore approximately 230 acres of BSB County owned property bordered by Little Basin Creek Road, Seef Trail Road, and Humbug Drive. This area would be enhanced to provide protection of downstream Inferients, Shirtle goopstrushly, refres the Purchase Provided Road, Seef Trail Road, and Humbug Drive. This area would be enhanced to provide protection of downstream Inferients, Shirtle goopstrushly, refresh cape includes construction of a stormwater restreation prote or tedes estimate and the Butte Chamber of Commerce. 28 Substitute Office of Trail Road, and Humbug Drive. This area would be enhanced to provide protection of downstream Inferients, Shirtle goopstrushly, refresh ender burning opportunity, and waterfowl humbug Drive. This area would be construction of a stormwater restorn prote or tedes estimate and the Butte Chamber of Commerce. 29 Substitute Office Office of Trail Road, and Humbug Drive. This area would be construction of a stormwater restorn prote or tedes estimate and the Dutte Basin Creek, ferroing, weed control of the protection of a stormwater restorn protection of the protectio	0 0 0	
Al Luebeck 494-262 Lee Miller 320 Anherst Ave. 494-262 Lee Miller 321 Anhabam 330-44177 George Parrett President Sprint of Columbia George Parrett President Sprint Gountain All Sprint George Street Between Montana Street and the Butte Chamber of Commerce. Construct carousel building near the Chamber of Commerce. Project does not meet legal threshold. Construct acrousel building near the Chamber of Commerce. Project does not meet legal threshold. Construct acrousel building near the Chamber of Commerce. Project does not meet legal threshold. Construct acrousel building near the Chamber of Commerce. Project does not meet legal threshold. Construct acrousel building near the Chamber of Commerce. Project does not meet legal threshold. Construct acrousel building near the Chamber of Commerce. Project does not meet legal threshold. Construct acrousel building near the Chamber of Commerce. Project does not meet legal threshold. Construct acrousel building near the Chamber of Commerce. Project does not meet legal threshold. Construct a Rail Again Humbug Drive. This are avould be construction of a St. Again threshold. Construct a Rail Road, and Hilled treat threshold. Construct a Rail Road, and recreation and the St. Again thresh	0 0	
227 N. Alabama Finish the walking trail of Montana Street and up to Copper (Green?) Way. Project does not meet legal threshold.	0	
President Sprint of Columbia 38 Gardens Carousel 3812 State Street 4814 2559 38 Restore approximately 230 acres of BSB County owned property bordered by Little Basin Creek 808 Age HTrail Road, and Humbug Drive. This area would be enhanced to provide protection of downstream fisheres, fishing opportunity, archery der hunting opportunity, and varefrowl hunting opportunity for the public, ideas for restoring this acreage includes construction of a stormwater retention pond to reduce sedimentation to Little Basin Creek, fencing, weed control, and constructing a parking lot on the west portion of the property. Charlie O'Leary 782-6504 37 Restore an approximate \$2 acre wetland into an urban bird sanctuary, avian park, and water creation area. The wetland is located just south of Interstate 90 and is not legally accessible to the public because of private land ownership issues. The proposal seeks to transfer private land barries to BSB County, clean up debris and water in the wetland area; remove ame tailings, contaminated soils and sediments, and, partially convert the area into a public park that would provide bird watching and picnicking. 38 2500 Sherman 38 2500 Sherman 38 2500 Sherman 39 10 Sherman 30 10 Sherman 31 10 Sherman 32 10 Sherman 33 250 Sherman 34 10 Sherman 35 10 Sherman 35 10 Sherman 36 10 Sherman 37 10 Sherman 38 250 Sherman 38 250 Sherman 39 10 Sherman 39 10 Sherman 30 10 Sherman	0	
Mike Flanick PO Box 37 Ramsay, MT 59748 S33-9530 Ramsay, MT 59748 S33-9530 Restore an approximate 52 acre wetland into an urban bird sanctuary, avian park, and water recreation area. The wetland is located just south of Interstate 90 and is not legally accessible to the public because of private land ownership issues. The proposal seeks to transfer private land parcels to 858 County, clean up debris and water in the wetland area, remove area mine tailines, ocontaminated soils and sediments; and, partially convert the area into a public park that would park with the school Principal Whittier School Principal 488 (217). Henry Butte, Montana 59701 48 Robert E. Olson George Grant Chapter of TU 617 N. Henry Butte, MT 59701 57 Robert E. Olson George Grant Chapter of TU 617 N. Henry Butte, MT 59701 58 Robert E. Olson George Grant Chapter of TU 617 N. Henry Butte, MT 59701 59 Dave Palmer 2217 N. Main Walkerville 480-3964 Box Palmer 2217 N. Main Walkerville 490-3964 Rehabilitate the Alice Pit into a recreation and fishing area. The pit would be restored to a pre-disturbance condition. Rob Baker (Baker Auto) and Steve Kostisch Rob Baker (Baker Auto) and Steve Kostisch Rob Baker (Baker Auto) and Steve Kostisch Build two softhal fields for Sutter High School. Rob Baker of Baker and to provide bland to the proper of the property. Little Basin Creek at Beef Trail and Humbug Drive. SE 1/4 of Section 24, T3N-Raid water recreation of the property. SE 1/4 of Section 24, T3N-Raid water recreation and six on the property. SE 1/4 of Section 24, T3N-Raid water recreation and park acrea to tanger private land to the representation of the provide bird water and and provide bird water from		
782-6504 recreation area. The wetland is located just south of Interstate 90 and is not legally accessible to staghornranch@gmail.com (post-plane) recreation area. The wetland is located just south of Interstate 90 and is not legally accessible to staghornranch@gmail.com (provide brid watching and picnishing source) recreation area. The wetland is located just south of Interstate 90 and is not legally accessible to staghornranch@gmail.com (provide brid watching and picnishing. 242,000 242,	0	No funding detail.
Whittier School Principal 2500 Sherman Butte, Montana 59701 406-533-2891 Robert E. Olson George Grant Chapter of TU 617 N. Henry Butte, MT 59701 560-3791 Dave Palmer 2217 N. Main Walkerville 490-3964 Rehabilitate the Alice Pit into a recreation and fishing area. The pit would be recontoured, partially backfilled, lined, and filled with water from Moulton Reservoir. Native fish would be planted in the pit lake and the surrounding area would be revergetated. A walking trail would be installed on the outer rim of the pit which would connect the scenic trail already on the Alice Knob to the walking trail which now ends at the Granite Mountain Memorial site. Whittier School Principal Wildca Garden needs a permanent fence. The park area needs improvements including fence by streets Ottawa, and deep layer on the Alice Pit Into a recreation and fishing area trail systems. The pond is located west of Gopper Mountain Baseball Fields. The fishing area would be restored to a pre-disturbance condition. Rehabilitate the Alice Pit into a recreation and fishing area. The pit would be recontoured, partially backfilled, lined, and filled with water from Moulton Reservoir. Native fish would be planted in the pit lake and the surrounding area would be revergetated. A walking trail would be installed on the outer rim of the pit which would connect the scenic trail already on the Alice Knob to the walking trail which now ends at the Granite Mountain Memorial site. South of Interstate 90 behind BPM. John Trudnowski Jirudnowski@wet-Ilc.com and Les Castern for Skyline Sportsmen Rob Baker (Baker Auto) and Steve Stosich Restore and develop area, pond south of Butte Chamber of Commerce. Make pond into kids fishing pond. East of Kaw, north of	0	Detailed budget with proposal.
Robert E. Olson George Grant Chapter of TU 617 N. Henry Butte, MT 59701 560-3791 Dave Palmer 2217 N. Main Walkerville 490-3964 Skyline Sportsmen Assoc. Develop fishing pond/swimming hole in the pond area behind the Butte Plaza Mall. John Trudnowski jitrudnowski@wet-llc.com and Les Castern for Skyline Sportsmen Rob Baker (Baker Auto) and Steve Stosich Construct a fish pond on Grove Gulch located west of the Copper Montana Basebal Fields. The fishing area would also incorporate bike trails connected to other area trail systems. The pond itself would be a kids fishing pond which would be stocked annually with trout. The surrounding area would be restored to a pre-disturbance condition. Rehabilitate the Alice Pit into a recreation and fishing area. The pit would be recontoured, partially backfilled, lined, and filled with water from Moulton Reservoir. Native fish would be planted in the pit lake and the surrounding area would be revegetated. A walking trail would be installed on the outer rim of the pit which would connect the scenic trail already on the Alice Knob to the walking trail which now ends at the Granite Mountain Memorial site. South of Interstate 90 behind BPM. South of Interstate 90 behind BPM. Restore and develop area, pond south of Butte Chamber of Commerce. Make pond into kids fishing pond. Sw of Butte Chamber of Commerce 1,000,000 East of Kaw, north of	0	
Dave Palmer 2217 N. Main Walkerville 490-3964 Skyline Sportsmen Assoc. Develop fishing pond/swimming hole in the pond area behind the Butte Plaza Mall. John Trudnowski jtrudnowski@wet-llc.com and Les Castern for Skyline Sportsmen Rob Baker (Baker Auto) and Steve Stosich Partially backfilled, lined, and filled with water from Moulton Reservoir. Native fish would be planted in the pit lake and the surrounding area would be revegetated. A walking trail would be installed on the outer rim of the pit which would connect the scenic trail already on the Alice Knob to the walking trail which now ends at the Granite Mountain Memorial site. South of Interstate 90 behind BPM. SW of Butte Chamber of Commerce 1,000,000 1,000,000 East of Kaw, north of	0	No cost detail.
John Trudnowski Trudnowski@wet-Ilc.com and Les Castern for Skyline Sportsmen Rob Baker (Baker Auto) and Steve Stosich John Trudnowski Restore and develop area, pond south of Butte Chamber of Commerce. Make pond into kids fishing pond. SW of Butte Chamber of Commerce 1,000,000 1,000,000 East of Kaw, north of East of Kaw, north of	0	No cost detail.
ftrudnowski@wet-llc.com Restore and develop area, pond south of Butte Chamber of Commerce. Make pond into kids SW of Butte Chamber of Commerce 1,000,000	0	No cost detail.
Rob Baker (Baker Auto) and Steve Stosich Build two softball fields for Butte High School Rob Baker of Baker Auto has offered land to East of Kaw, north of	0	No cost detail. Same as idea #3.
68 Butte, MT 59701 782-5292 School Dist. #1 for the construction of these fields, 2 to 4 acres. Site prep and excavation of planned site. Project does not meet legal threshold. School Dist. #1 for the construction of these fields, 2 to 4 acres. Site prep and excavation of Marcia. It lies behind Baker Auto.	0	
Susan Mackey Connect and adding to the trails from around the Chamber of Commerce to those that lead to completestreets4butte@gmail.co m Connect and adding to the trails from around the Chamber of Commerce to those that lead to Ramsay. Join future trails and greenways-essentially connecting neighborhoods and the Butte community. Anywhere roadways/trails are built or reconstructed, looking at existing trails in particular.	0	Costs unknown.
Fran Doran and Neal Egan 900 W. Silver, 782-0793 fdoran@bresnan.net Barb Kenison, 901 W. Silver 782-6841, bkenison@bresnan.net Barb Kenison@bresnan.net	0	
Judy Kruzich and Pyllis Hargrave Butte Spay/Nueter Task Force Butte Spay/Nueter Task Force Judy Kruzich and Incorporate a dog park into one of the restored lands in the Butte area. Project does not meet legal areas on South Excelsior or Cinders Field	0	
Kathy Jangula tkjangiel1@gmail.com 490-7396 Complete the Alice Knob trail system to replace lost recreation opportunities for the Walkerville community. The project would include a parking lot and gravel trail with a native plant garden to exhibit native vegetation, trees and shrubs. The trail would connect to the Granite Mountain Memorial and Mountain Con trails. Project does not meet legal threshold. Lower section of the reclaimed Alice Knob east of Sherman School, then to Granite Mine Memorial.		
Butte Silver Bow Purchase a 225 acre tract of land on Timber Butte to preserve and protect a functioning natural habitat with a diversity of native vegetation in the uplands of the Little Basin Creek drainage. The project would provide public access and connectivity to other public resources in the area BNRC Recommendation General funding pool to be used for recreation projects as needed and determined during restoration activities.	0	Detailed proposal. To be determined during restoration

Total

7,242,000

1,000,000

Small/Miscellaneous Projects Butte Area One Restoration Project Ideas

Idea #	Submitted by	Project Idea	II ocation	Total Requested Funding (\$)	Total Recommended Funding (\$)	Cost Notes
1 5	Karen Alley 560-5628	Educate all 8th grade students on watershed and revegetation issues in the Butte Silver Bow area, possibly with cooperation from Montana Tech.	East Middle School classrooms - 8th grade - field trips to areas to revegetate + visit areas impacted by mining damage.	10,000	0	No funding detail.
6	Larry Driscoll, et al East Middle School 533-2634	Establish a "People's Garden" at East Middle School. Sustainable practices such as using local mulch recycled from BSB landfill and use of gathered rainwater from East's expansive roofing system and producing locally grown items will emphasize environmental stewardship. Food donated to local food bank or sold at farmers market. Project does not meet legal threshold.	East Middle School		0	No funding detail.
19	Noor Parwana 782-3682 nparwena@hotmail.com	It would be nice to have a program available that would provide clean soil to Butte citizens in uptown (or Flats) so they can safely grow food - community gardens would fit in this category. Project does not meet legal threshold.	Anywhere in Butte where a group wants to start a community garden (or to private gardens if feasible)		0	No funding detail.
35	Mike Flanick PO Box 37 Ramsay, MT 59748 533-9530	Purchase approximately 2,185 acres of ranch land north of Ramsay. The land would be acquired a replacement of lost or injured resources. The property contains large swales made up of grassy meadows like those that would have existed in BAO before development.	,	0	0	No funding detail.
40	Butte Restoration Alliance	determine if a clean water source would be available to drill a well to irrigate reclaimed mine yard areas. If clean water was able to be utilized on-site the project would drill and develop an irrigation system in the mine yards. Using on-site wells to irrigate the mine yards would reduce	Mountain Con, The Original, Stewart, Anselmo and other	500,000	0	No cost detail.

Idea #	Submitted by	Project Idea	II ocation	Total Requested Funding (\$)	Total Recommended Funding (\$)	Cost Notes
45	Kathleen Hadley National Center for Appropriate Technology P.O. Box 3838 Butte, MT 59701 494-4572	community Composting: The community compost project would use workshops to educate community members on how to properly compost food and yard wastes in Butte, and how compost can aid not only in waste reduction and soil improvement but in water retention and	The project is the entire Butte community, training location is at NCAT, 3040 Continental Dr.	500,000	0	No cost detail.
46	Kevin D. Curtis 1117 N. Emmett Butte, MT 59701 782-4149	Butte-Silver Bow spend \$5 Million in power bills to heat and light our school and government buildings. That's \$5 Million of tax payer's money sent directly out of state each and every year. And that number will rise every year as power becomes more expensive. The BNRC should spend the restoration money in a way that would benefit Butte in perpetuity. The money should be spent to buy and install wind turbines on reclaimed land in and around Butte. The energy created would totally offset the massive power bills and free up millions and millions in tax dollars that would otherwise go out of state. After six years the project would recoup all costs and profits would be realized. During the first six years Butte-Silver Bow will be saving \$5 Million a year in power bills freeing up tax dollars to spend on infrastructure, clean-up, health programs, or whatever the people decide. After the initial six years, in addition to no power bills, Butte-Silver Bow would see huge profits which could be used to lower taxes, improve the water system, attract new business, and improve schools. The profits also could be used for clean-up projects for ever. This is an idea that will benefit Butte-Silver Bow in perpetuity. I have seen this very idea work first hand in Denmark, where many municipalities have invested in themselves this way with great success. This idea, in my opinion, would be the best bang-for-the-buck. This ia an idea that would serve us well for the next 100 years and longer as the benefits snowball. Project does not meet legal threshold.			0	No funding detail.
74	onthedivide@rocketmail.c om 406-565-6735	lincentives for installing native landscapes: rain gardens: reducing furt area; controlling run-off;	Spaces in and around Silver Bow Creek	224,285	0	Detailed budget attached to proposal.

ldea #	Submitted by	Project Idea	Location	Total Requested Funding (\$)	Total Recommended Funding (\$)	Cost Notes
75	Dr. Kelly Dixon The University of Montana Kelly.Dixon@mso.umt.edu	Develop local partnerships and educational opportunities to update existing architectural surveys, document and restore elements of mine yards, , develop interpretive signage, explore potential for compatible public uses of historic buildings, sites, structures and develop long-term archeological research related to topics such as human-environment interactions and human ecology. Project does not meet legal threshold.			0	
77	Mike Flanick PO Box 37 Ramsay, MT 59748 533-9530	This idea is to install public education signage with specifications, data, and other information at trails, streets, and restored sites along Silver Bow Creek.	Silver Bow Creek corridor to Ramsay.	100,000	0	No cost detail.
78	Kumar Ganesan Montana Tech Kganesan@mtech.edu	both captured by the devices and leaving the device; phase 2 would analyze system-wide performance, including contaminant loading to sedimentation basins; and, phase 3 would involve system optimization.	Civic Center Area, Missoula Gulch Area	230,000	0	For all three phases.
82	Marcee Cameron marcee.cameron@mse- ta.com	Placement of heated structure within the Whittier Garden to serve as a year-round greenhouse and meeting area. Native plants would be grown and made available to the community along with planting/growing information as well as assistance from the Garden Club members. Project does not meet legal threshold.	Adjacent to Whittier School on the George Parrot Field		0	
84	Dr. Courtney Young Dept Head, Metallurgical & Materials Engineering Montana Tech cyoung@mtech.edu 496-4158	This project would involve funding Montana Tech research on potentially backfilling the Berkley Pit with slag and contaminated mine wastes. The emphasis of the study would be on geochemical reactions between pit lake water and potential backfill material.	Berkley Pit	450,000	0	No cost detail. Would involve Tech professors and three graduate students.
85	Carol Link 134 S. Main St. Butte	Education, PR spot on TV, radio, newspaper, brochures to let people know about having soil tested before they garden, keeping pets out of mine waste, how to make sure waste doesn't enter your home inadvertently. The only way newcomers find out is through neighbors who know, not the city, county, health dept. or any EPA, CTEC or govt. service. Project does not meet legal threshold.	Garden shops, Murdochs, Wagners, Triple S, etc.		0	
86	Mary Kay Craig Carol Link George H. Waring James Dolan Scott Musgrove Essie Etcchingham	Support Noor Parwana idea to supply clean soil for growing food gardens in uptown Butte. Project does not meet legal threshold.			0	
	BNRC Recommendation	General funding pool for small/miscellaneous projects to be considered through 2016 and capped at \$100,000 each.			1,000,000	To be determined during restoration

BNRC Restoration Recommendation Summary								
Project Category	Category Allocation Total (\$)	Total Requested Funding (\$)						
Restoration of the Upper Silver Bow Creek								
corridor	10,000,000	36,100,000						
Mine waste area restoration/revegetation	6,000,000	13,276,000						
Stream restoration	4,000,000	16,950,000						
Municipal water system improvements	10,000,000	15,000,000						
Storm water	0	200,000						
Recreation	1,000,000	7,242,000						
Small/miscellaneous projects	1,000,000	2,014,285						
Grand Total	32,000,000	90,782,285						